
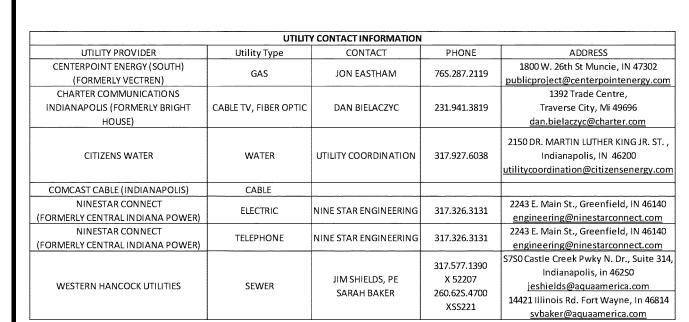


GENERAL LOCATION MAP





PLANNED UNIT DEVELOPMENT PLANS FOR: **Mulit-use Residential and Commercial development** Section 1, Township 16 North, Range 5 East, Handcock County, Indiana.

Project Jurisdiction Summary

Sanitary Sewer Utility: Western Hancock Utilities (Aqua Indiana) 150 Dr. Martin Luther King Jr. St. 5750 Castle Creek Pwky N. Dr., Suite 314, Indianapolis, in 46200 Indianapolis, in 46250 (317) 577-1390

Citizens Water

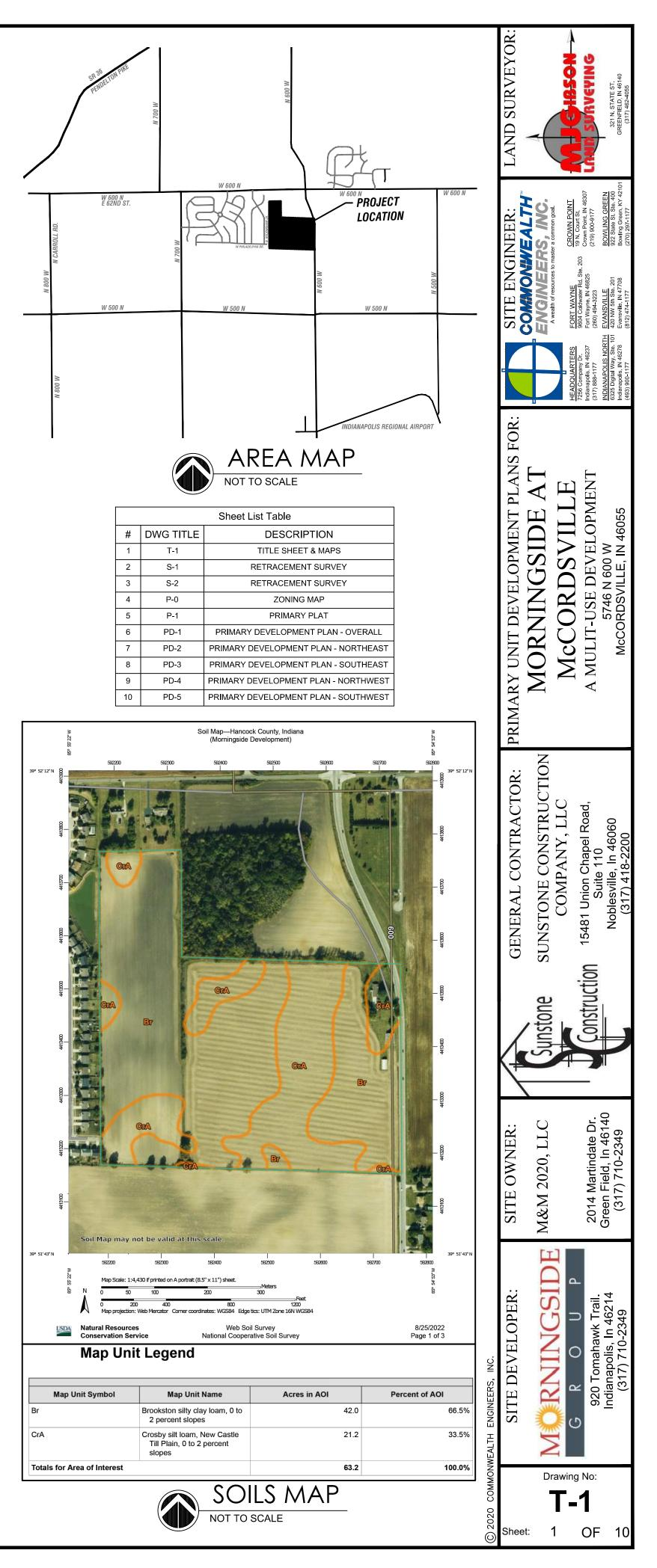


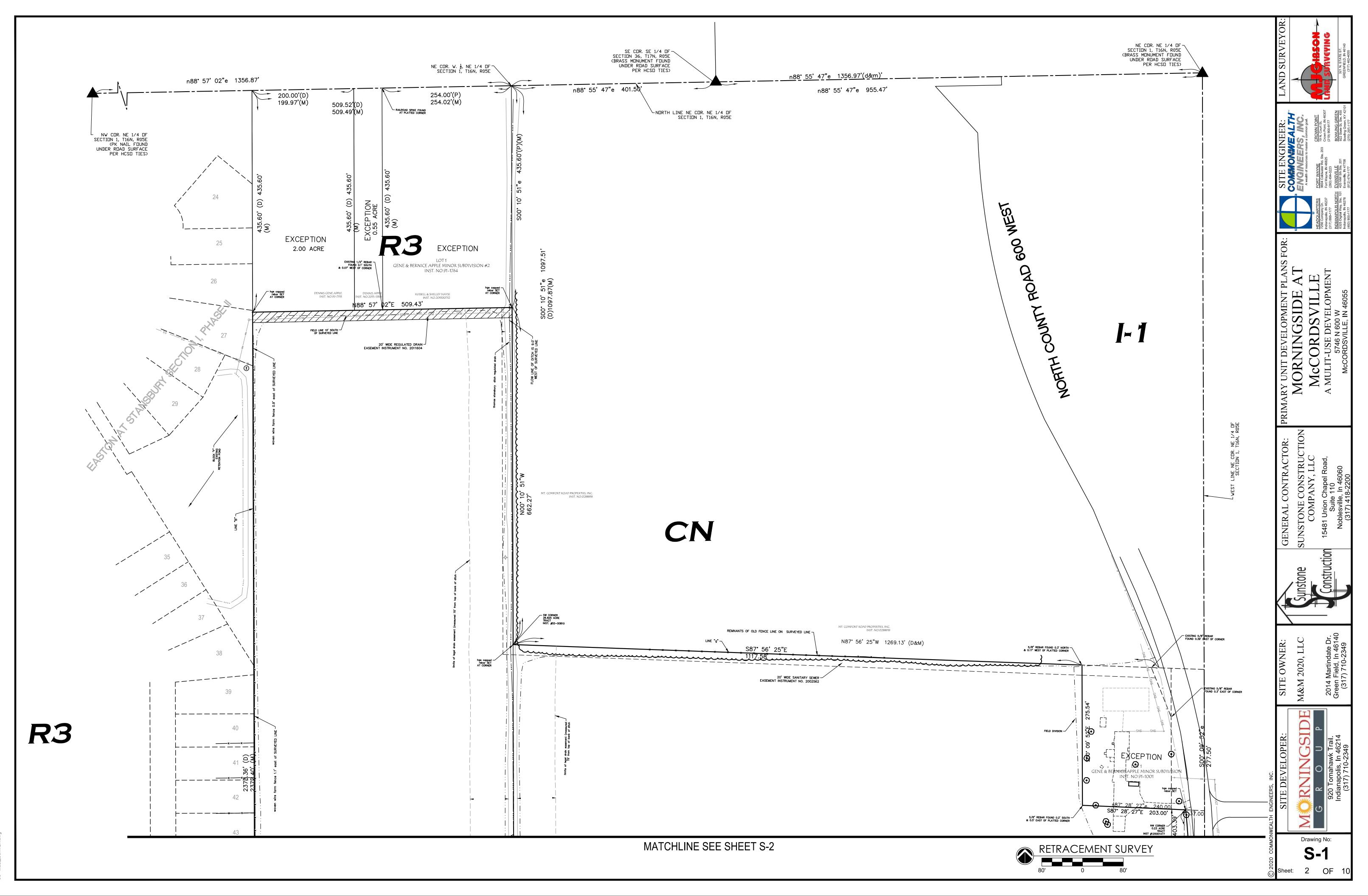
DATE: 2/24/2023


orm Sewer, Site Drainage, SWPPP & 111 S American Legion Place, Suite 171 Hancock County Annex Greenfield, IN 46140 (317) 477-1150

<u>Street:</u> McCordsville Public Works 6280 W 800 N McCordsville, IN 46055 (317) 335-3493

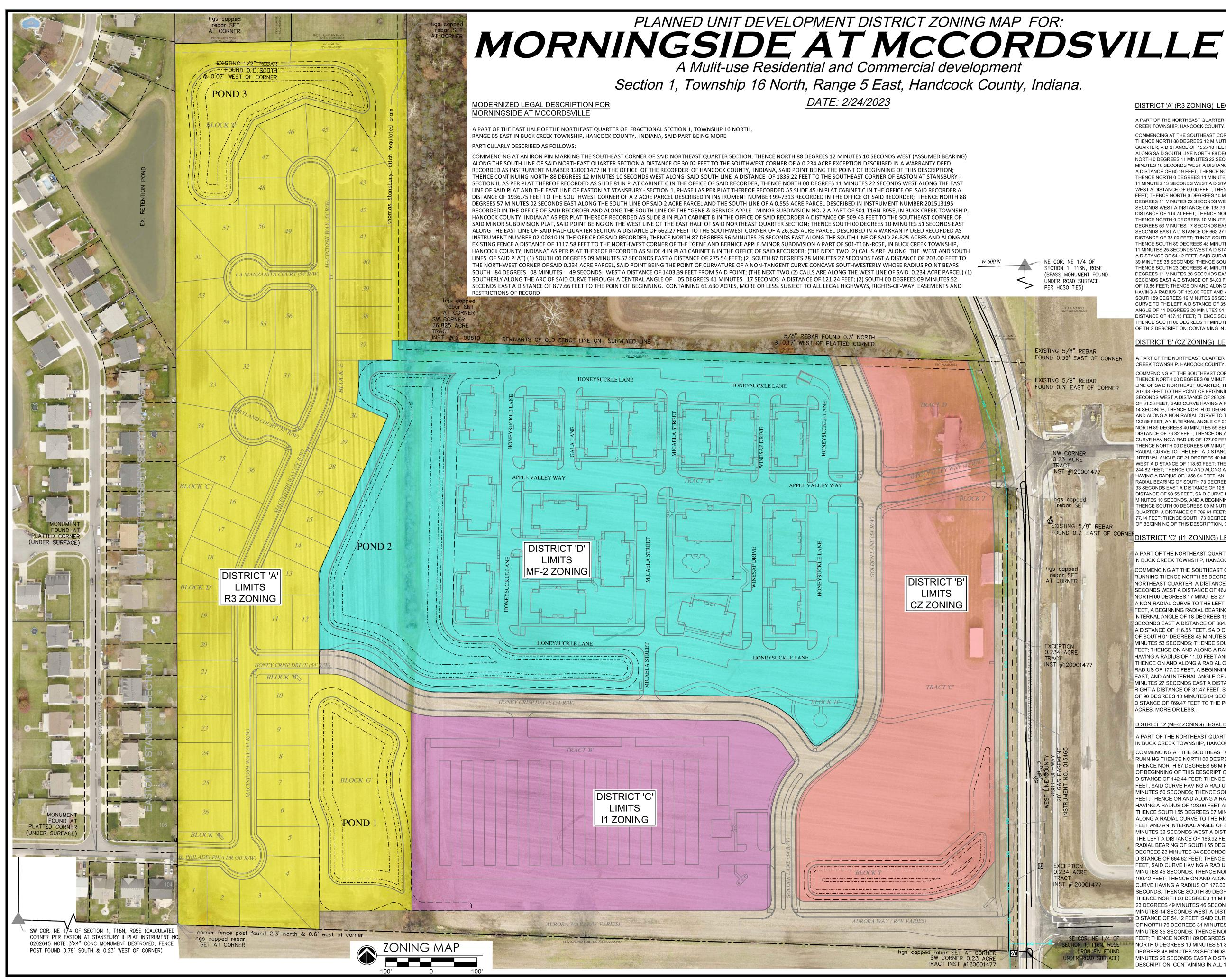
Plan Commission: Town of McCordsville Planning and Building Department 6280 W 800 N McCordsville, IN 46055 (317) 335-3604







AM



DISTRICT 'A' (R3 ZONING) LEGAL DESCRIPTION:

A PART OF THE NORTHEAST QUARTER OF FRACTIONAL SECTION 1, TOWNSHIP 16 NORTH, RANGE 05 EAST IN BUCK CREEK TOWNSHIP. HANCOCK COUNTY. INDIANA. BEING DESCRIBED AS FOLLOWS:

HE SOUTHEAST CORNER OF THE NORTHEAST QUARTER OF SAID SECTION 1. AND RUNNIN ENCE NORTH 88 DEGREES 12 MINUTES 12 SECONDS WEST. ON AND ALONG THE SOUTH LINE OF THE NORTHEAST NCE OF 1555 18 FEET TO THE POINT OF BEGINNING OF THIS DESCRIPTION: THENCE CONTINUING ALONG SAID SOUTH LINE NORTH 88 DEGREES 12 MINUTES 12 SECONDS WEST A DISTANCE OF 311.10 FEET: THENCE MINUTES 22 SECONDS WEST A DISTANCE OF 272.68 FEET; THENCE NORTH 0 DEGREES 12 THENCE NORTH 0 DEGREES 10 MINUTES 30 SECONDS WES THENCE NORTH 0 DEGREES 11 MINUTES 22 SECONDS WEST A DISTANCE OF 61 00 FEET ECONDS WEST A DISTANCE OF 61.00 FEET: THENCE NORTH 0 DEGREES NDS WEST A DISTANCE OF 59 00 FEET: THENCE NORTH 0 DEGREES 11 MINUTES 22 SECONDS MINUTES 26 SECONDS WEST A DISTANCE OF 69.0 ANCE OF 85.41 FEET: THENCE NORTH 0 HENCE NORTH 0 DEGREES 13 MINUTES 2 ENCE NORTH 0 DEGREES 08 MINUTES 51 SECONDS WEST A THENCE NORTH () DEGREES 11 MINUTES 22 SECONDS WEST A DISTANCE OF 318 46 FEE ECONDS WEST A DISTANCE OF 355.10 FEET: THENCE NORTH 88 THENCE SOUTH 00 DEGREES 10 MINUTES IENCE SOUTH 89 DEGREES 48 MINUTES 23 SECONDS WEST A CONDS FAST A DISTANCE OF 42 99 FEE IENCE SOUTH 89 DEGREES 48 MINUTES 41 SECONDS WEST A DISTANCE OF 72.99 FEET: THENCE SOUTH 0 DEGREE ONDS WEST A DISTANCE OF 45 23 FEET: THENCE ON AND ALONG A RADIAL CURVE TO THE RIGHT 7.00 FEET AND AN INTERNAL ANGLE OF 13 DEGREES ONDS EAST A DISTANCE OF 73.70 FEET DEGREES 11 MINUTES 28 SECONDS EAST A DISTANCE OF 169 52 FEET: THENCE SOUTH 0 DEGREES 02 MINUTES 1 SECONDS EAST A DISTANCE OF 54:00 FEET: THENCE NORTH 89 DEGREES 48 MINUTES 28 SECONDS EAST A DISTANC OF 19.86 FEET: THENCE ON AND ALONG A RADIAL CURVE TO THE RIGHT A DISTANCE OF 66.28 FEET. SAID CURVE 123.00 FEET AND AN INTERNAL ANGLE OF 30 DEGREES 52 MINUTES 27 SECONDS: THENCE CURVE TO THE LEFT A DISTANCE OF 35.47 FEET. SAID CURVE HAVING A RADIUS OF 177.00 FEET AND AN INTERNA ANGLE OF 11 DEGREES 28 MINUTES 51 SECONDS: THENCE SOUTH 00 DEGREES 17 MINUTES 27 SECONDS EAST A DISTANCE OF 437.13 FEET: THENCE SOUTH 89 DEGREES 52 MINUTES 37 SECONDS WEST A DISTANCE OF 203.08 FEE THENCE SOUTH 00 DEGREES 11 MINUTES 28 SECONDS EAST A DISTANCE OF 40.00 FEET TO THE POINT OF BEGINNII OF THIS DESCRIPTION, CONTAINING IN ALL 20.199 ACRES, MORE OR LESS

DISTRICT 'B' (CZ ZONING) LEGAL DESCRIPTION

A PART OF THE NORTHEAST QUARTER OF FRACTIONAL SECTION 1, TOWNSHIP 16 NORTH. RANGE 05 EAST IN BUCK

COMMENCING AT THE SOUTHEAST CORNER OF THE NORTHEAST OUARTER OF SAID SECTION 1, AND RUNNING THENCE NORTH 00 DEGREES 09 MINUTES 52 SECONDS WEST A DISTANCE OF 111.25 FEET TO A POINT ON THE EAS LINE OF SAID NORTHEAST QUARTER: THENCE SOUTH 89 DEGREES 49 MINUTES 19 SECONDS WEST A DISTANCE OF 207.48 FEET TO THE POINT OF BEGINNING OF THIS DESCRIPTION: THENCE SOUTH 89 DEGREES 49 MINUTES 19 SECONDS WEST A DISTANCE OF 280 28 FEET: THENCE ON AND ALONG A RADIAL CURVE TO THE RIGHT A DISTANC OF 31.38 FEET. SAID CURVE HAVING A RADIUS OF 20.00 FEET AND AN INTERNAL ANGLE OF 89 DEGREES 53 MINUTES THENCE NORTH 00 DEGREES 17 MINUTES 27 SECONDS WEST A DISTANCE OF 156.21 FEET: THENCE ON SAID CURVE HAVING A RADIUS OF) FEET, AN INTERNAL ANGLE OF 55 DEGREES 28 MINUTES 05 SECONDS, AND A BEGINNING RADIAL BEARING O THENCE NORTH 55 DEGREES 07 MINUTES 29 SECONDS EAST A STANCE OF 76 82 FEFT: THENCE ON AND ALONG A RADIAL CURVE TO THE LEFT A DISTANCE OF 170 80 FEFT. SAID CURVE HAVING A RADIUS OF 177.00 FEET AND AN INTERNAL ANGLE OF 55 DEGREES 17 MINUTES 15 SECONDS: HENCE ON AND ALONG DEGREES 40 MINUTES 50 SECONDS: THENCE NORTH 21 DEGREES 50 MINUTES 36 SECOND WEST A DISTANCE OF 118.50 FEET: THENCE SOUTH 87 DEGREES 56 MINUTES 21 SECONDS EAST A DISTANCE OF THENCE ON AND ALONG A NON-RADIAL CURVE TO THE RIGHT A DISTANCE OF 177 48 FEET. SAID CURV 1356.94 FEET AN INTERNAL ANGLE OF 7 DEGREES 29 MINUTES 54 SECONDS AND A BEGINNING DISTANCE OF 90 55 FEET, SAID CURVE HAVING A RADIUS OF 1352 49 FEET, AN INTERNAL ANGLE OF 3 DEGREES 5 MINUTES 10 SECONDS AND A REGINNING RADIAL BEARING OF SOUTH 86 DEGREES 00 MINUTES 05 SECONDS WES THENCE SOUTH 00 DEGREES 09 MINUTES 52 SECONDS EAST, PARALLEL WITH THE EAST LINE OF THE NORTHEAST QUARTER, A DISTANCE OF 709.61 FEET; THENCE SOUTH 38 DEGREES 08 MINUTES 33 SECONDS WEST A DISTANCE OI 77.14 FEET; THENCE SOUTH 73 DEGREES 16 MINUTES 09 SECONDS WEST A DISTANCE OF 93.54 FEET TO THE POINT OF BEGINNING OF THIS DESCRIPTION, CONTAINING IN ALL 7.914 ACRES, MORE OR LESS

FOUND 0.7' EAST OF CORNEF DISTRICT 'C' (11 ZONING) LEGAL DESCRIPTION

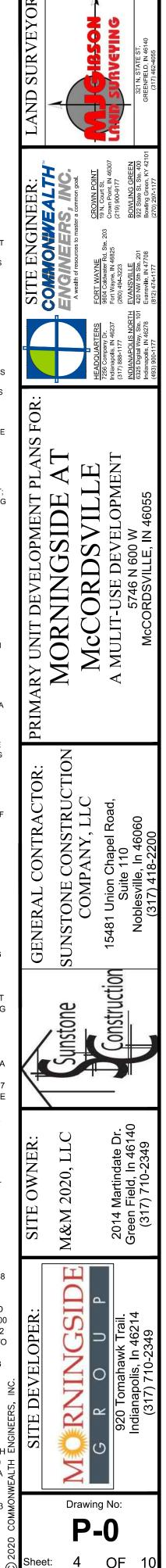
A PART OF THE NORTHEAST QUARTER OF FRACTIONAL SECTION 1, TOWNSHIP 16 NORTH, RANGE 05 EAST J BUCK CREEK TOWNSHIP, HANCOCK COUNTY, INDIANA, BEING DESCRIBED AS FOLLOWS

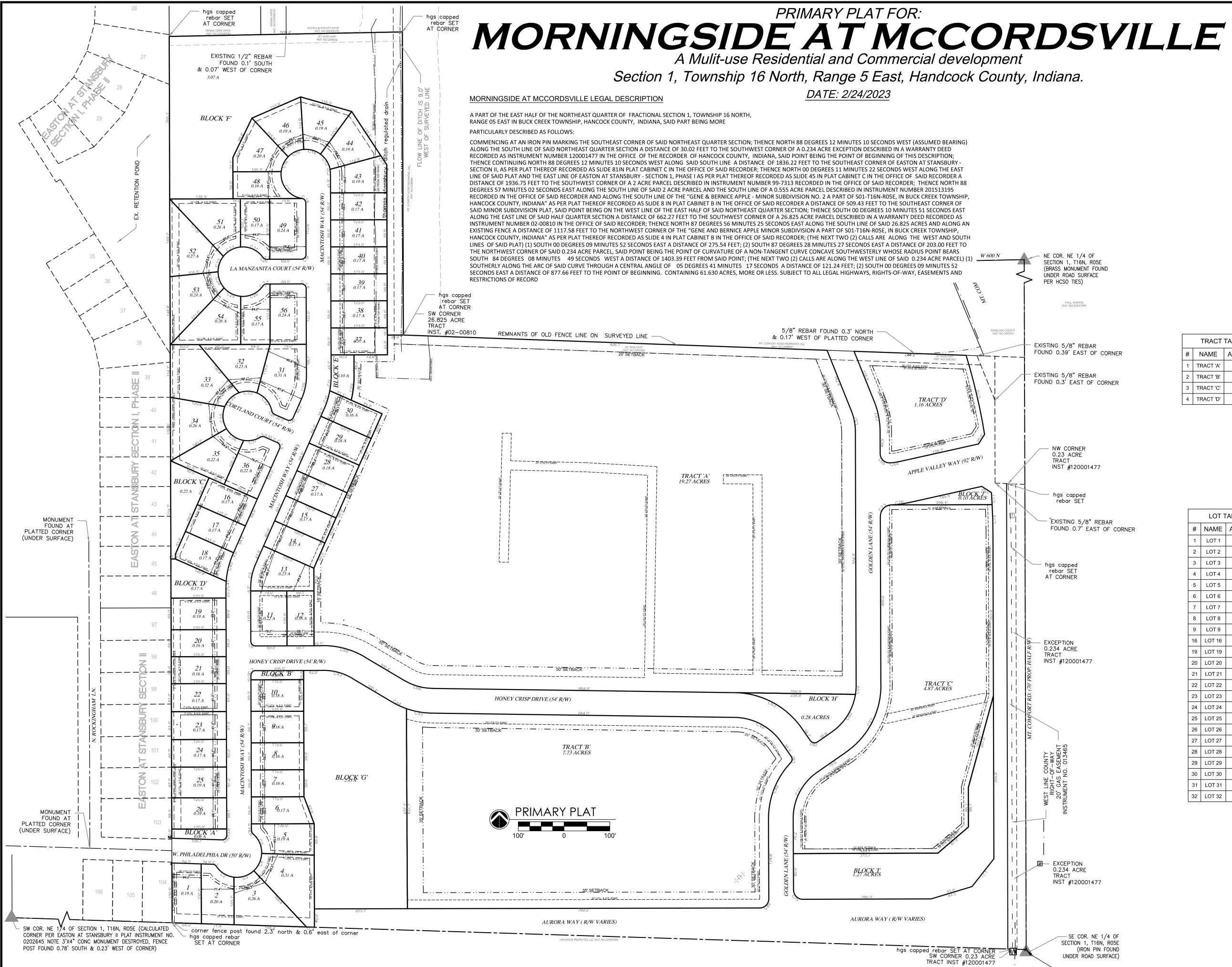
COMMENCING AT THE SOUTHEAST CORNER OF THE NORTHEAST QUARTER OF SAID SECTION 1, AND RUNNING THENCE NORTH 88 DEGREES 12 MINUTES 12 SECONDS WEST, ALONG THE SOUTH LINE OF THE NORTHEAST QUARTER, A DISTANCE OF 1373.91 FEET; THENCE NORTH 00 DEGREES 17 MINUTES 27 SECONDS WEST A DISTANCE OF 46.81 FEET TO THE POINT OF BEGINNING OF THIS DESCRIPTION; THENCE NORTH 00 DEGREES 17 MINUTES 27 SECONDS WEST A DISTANCE OF 437.13 FEET; THENCE ON AND ALONG A NON-RADIAL CURVE TO THE LEFT A DISTANCE OF 56.59 FEET, SAID CURVE HAVING A RADIUS OF 177.00 FEET, A BEGINNING RADIAL BEARING OF NORTH 19 DEGREES 12 MINUTES 04 SECONDS EAST, AND AN INTERNAL ANGLE OF 18 DEGREES 19 MINUTES 04 SECONDS; THENCE SOUTH 89 DEGREES 11 MINUTES 28 SECONDS EAST A DISTANCE OF 664.04 FEET; THENCE ON AND ALONG A NON-RADIAL CURVE TO THE RIGHT A DISTANCE OF 116.55 FEET, SAID CURVE HAVING A RADIUS OF 127.41 FEET, A BEGINNING RADIAL BEARING OF SOUTH 01 DEGREES 45 MINUTES 16 SECONDS WEST, AND AN INTERNAL ANGLE OF 53 DEGREES 24 MINUTES 53 SECONDS; THENCE SOUTH 34 DEGREES 52 MINUTES 32 SECONDS EAST A DISTANCE OF 38.33 FEET; THENCE ON AND ALONG A RADIAL CURVE TO THE RIGHT A DISTANCE OF 15.04 FEET, SAID CURVE HAVING A RADIUS OF 11.00 FEET AND AN INTERNAL ANGLE OF 78 DEGREES 20 MINUTES 20 SECONDS; THENCE ON AND ALONG A RADIAL CURVE TO THE LEFT A DISTANCE OF 135.17 FEET, SAID CURVE HAVING A RADIUS OF 177.00 FEET, A BEGINNING RADIAL BEARING OF SOUTH 46 DEGREES 32 MINUTES 12 SECONDS EAST, AND AN INTERNAL ANGLE OF 43 DEGREES 45 MINUTES 15 SECONDS; THENCE SOUTH 00 DEGREES 17 MINUTES 27 SECONDS EAST A DISTANCE OF 174.63 FEET; THENCE ON AND ALONG A RADIAL CURVE TO THE RIGHT A DISTANCE OF 31.47 FEET, SAID CURVE HAVING A RADIUS OF 20.00 FEET AND AN INTERNAL ANGLE OF 90 DEGREES 10 MINUTES 04 SECONDS; THENCE SOUTH 89 DEGREES 52 MINUTES 37 SECONDS WEST A DISTANCE OF 769.47 FEET TO THE POINT OF BEGINNING OF THIS DESCRIPTION, CONTAINING IN ALL 7.730 ACRES, MORE OR LESS.

DISTRICT 'D' (MF-2 ZONING) LEGAL DESCRIPTION:

A PART OF THE NORTHEAST QUARTER OF FRACTIONAL SECTION 1, TOWNSHIP 16 NORTH, RANGE 05 EAST IN BUCK CREEK TOWNSHIP, HANCOCK COUNTY, INDIANA, BEING DESCRIBED AS FOLLOWS:

COMMENCING AT THE SOUTHEAST CORNER OF THE NORTHEAST QUARTER OF SAID SECTION 1, AND RUNNING THENCE NORTH 00 DEGREES 09 MINUTES 52 SECONDS WEST A DISTANCE OF 1293.57 FEET; THENCE NORTH 87 DEGREES 56 MINUTES 26 SECONDS WEST A DISTANCE OF 431.42 FEET TO THE POINT OF BEGINNING OF THIS DESCRIPTION; THENCE SOUTH 21 DEGREES 50 MINUTES 36 SECONDS EAST A DISTANCE OF 142.44 FEET: THENCE ON AND ALONG A RADIAL CURVE TO THE RIGHT A DISTANCE OF 46.54 FEET, SAID CURVE HAVING A RADIUS OF 123.00 FEET AND AN INTERNAL ANGLE OF 21 DEGREES 40 MINUTES 50 SECONDS; THENCE SOUTH 00 DEGREES 09 MINUTES 46 SECONDS EAST A DISTANCE OF 554.58 FEET; THENCE ON AND ALONG A RADIAL CURVE TO THE RIGHT A DISTANCE OF 118.69 FEET, SAID CURVE HAVING A RADIUS OF 123.00 FEET AND AN INTERNAL ANGLE OF 55 DEGREES 17 MINUTES 15 SECONDS; THENCE SOUTH 55 DEGREES 07 MINUTES 29 SECONDS WEST A DISTANCE OF 38.82 FEET; THENCE ON AND ALONG A RADIAL CURVE TO THE RIGHT A DISTANCE OF 17.28 FEET, SAID CURVE HAVING A RADIUS OF 11.00 FEET AND AN INTERNAL ANGLE OF 89 DEGREES 59 MINUTES 59 SECONDS; THENCE NORTH 34 DEGREES 52 MINUTES 32 SECONDS WEST A DISTANCE OF 34.65 FEET; THENCE ON AND ALONG A NON-RADIAL CURVE TO THE LEFT A DISTANCE OF 166.92 FEET, SAID CURVE HAVING A RADIUS OF 181.41 FEET, A BEGINNING RADIAL BEARING OF SOUTH 55 DEGREES 03 MINUTES 30 SECONDS WEST, AND AN INTERNAL ANGLE OF 53 DEGREES 23 MINUTES 34 SECONDS; THENCE NORTH 89 DEGREES 11 MINUTES 28 SECONDS WEST A DISTANCE OF 664.62 FEET; THENCE ON AND ALONG A RADIAL CURVE TO THE RIGHT A DISTANCE OF 63.95 FEET, SAID CURVE HAVING A RADIUS OF 122.28 FEET AND AN INTERNAL ANGLE OF 29 DEGREES 57 MINUTES 45 SECONDS; THENCE NORTH 59 DEGREES 19 MINUTES 05 SECONDS WEST A DISTANCE OF 100.42 FEET; THENCE ON AND ALONG A RADIAL CURVE TO THE LEFT A DISTANCE OF 95.38 FEET, SAID CURVE HAVING A RADIUS OF 177.00 FEET AND AN INTERNAL ANGLE OF 30 DEGREES 52 MINUTES 27 SECONDS; THENCE SOUTH 89 DEGREES 48 MINUTES 21 SECONDS WEST A DISTANCE OF 19.72 FEET; THENCE NORTH 00 DEGREES 11 MINUTES 28 SECONDS WEST A DISTANCE OF 169.52 FEET; THENCE NORTH 23 DEGREES 49 MINUTES 46 SECONDS EAST A DISTANCE OF 368.63 FEET; THENCE NORTH 66 DEGREES 10 MINUTES 14 SECONDS WEST A DISTANCE OF 73.70 FEET; THENCE ON AND ALONG A CURVE TO THE LEFT A DISTANCE OF 54.12 FEET, SAID CURVE HAVING A RADIUS OF 227.00 FEET, A BEGINNING RADIAL BEARING OF NORTH 76 DEGREES 31 MINUTES 50 SECONDS WEST, AND AN INTERNAL ANGLE OF 13 DEGREES 39 MINUTES 35 SECONDS; THENCE NORTH 00 DEGREES 11 MINUTES 25 SECONDS WEST A DISTANCE OF 45.23 FEET: THENCE NORTH 89 DEGREES 48 MINUTES 41 SECONDS EAST A DISTANCE OF 72.99 FEET: THENCE NORTH 0 DEGREES 10 MINUTES 51 SECONDS WEST A DISTANCE OF 42.99 FEET; THENCE NORTH 89 DEGREES 48 MINUTES 23 SECONDS EAST A DISTANCE OF 35.00 FEET; THENCE SOUTH 87 DEGREES 56 MINUTES 26 SECONDS EAST A DISTANCE OF 926.08 FEET TO THE POINT OF BEGINNING OF THIS DESCRIPTION, CONTAINING IN ALL 19.553 ACRES, MORE OR LESS.





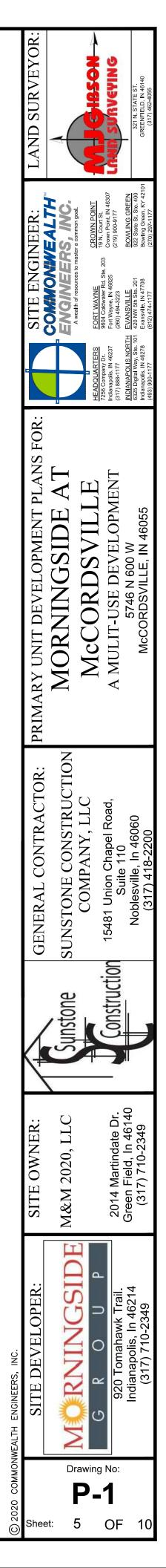
# NAME ACREAGE 1 TRACT 'A' 19.27 2 TRACT 'B' 7.73 3 TRACT 'C' 4.87	TRACT TABLE				
2 TRACT 'B' 7.73	#	NAME	ACREAGE		
	1	TRACT 'A'	19.27		
3 TRACT 'C' 4.87	2	TRACT 'B'	7.73		
	3	TRACT 'C'	4.87		
4 TRACT 'D' 1.16	4	TRACT 'D'	1.16		

BLOCK TABLE			
#	NAME	ACREAGE	
1	BLOCK 'A'	0.06	
2	BLOCK 'B'	0.05	
3	BLOCK 'C'	0.22	
4	BLOCK 'D'	0.17	
5	BLOCK 'E'	0.10	
6	BLOCK 'F'	3.07	
7	BLOCK 'G'	2.43	
8	BLOCK 'H'	0.28	
9	BLOCK 'l'	1.27	
10	BLOCK 'J'	0.10	

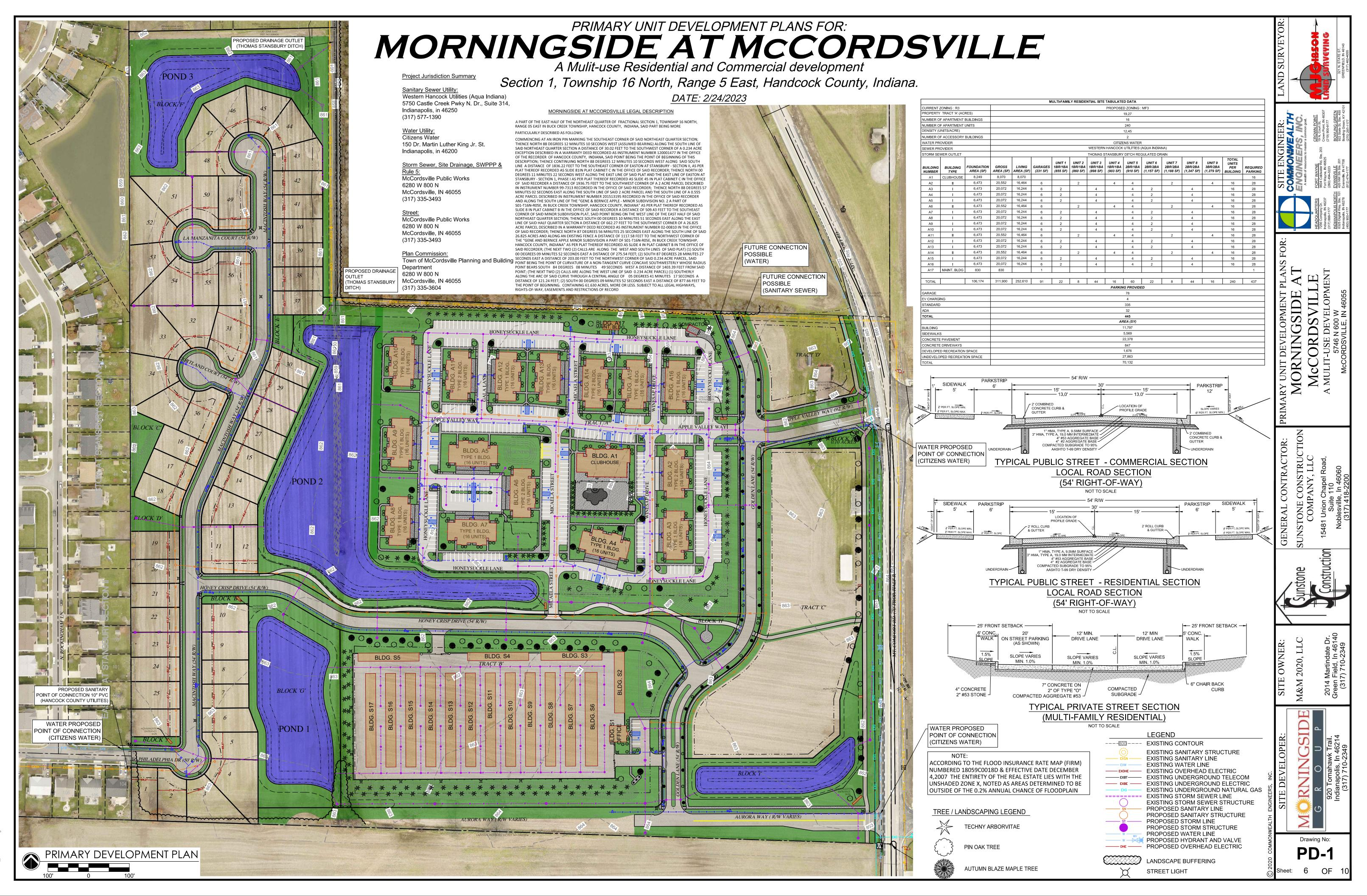
	LOT TABLE		
#	NAME	ACREAGE	
1	LOT 1	0.19	
2	LOT 2	0.20	
3	LOT 3	0.26	
4	LOT 4	0.31	
5	LOT 5	0.19	
6	LOT 6	0.17	
7	LOT 7	0.16	
8	LOT 8	0.16	
9	LOT 9	0.18	
16	LOT 16	0.17	
19	LOT 19	0.19	
20	LOT 20	0.16	
21	LOT 21	0.16	
22	LOT 22	0.17	
23	LOT 23	0.17	
24	LOT 24	0.17	
25	LOT 25	0.19	
26	LOT 26	0.19	
27	LOT 27	0.17	
28	LOT 28	0.18	
29	LOT 29	0.18	
30	LOT 30	0.16	
31	LOT 31	0.31	
1	1		

32 LOT 32 0.23

LOT TABLE				
#	NAME	ACREAGE		
33	LOT 33	0.32		
34	LOT 34	0.26		
35	LOT 35	0.22		
36	LOT 36	0.22		
38	LOT 38	0.17		
39	LOT 39	0.17		
40	LOT 40	0.17		
41	LOT 41	0.17		
42	LOT 42	0.17		
43	LOT 43	0.19		
44	LOT 44	0.19		
45	LOT 45	0.19		
46	LOT 46	0.19		
47	LOT 47	0.20		
48	LOT 48	0.16		
49	LOT 49	0.24		
50	LOT 50	0.17		
51	LOT 51	0.26		
52	LOT 52	0.27		
53	LOT 53	0.24		
54	LOT 54	0.26		
55	LOT 55	0.17		
56	LOT 56	0.24		







:/22/2023 9:05 AM 0-MSD_PRIMARY.dwg