AREA LOCATION MAP

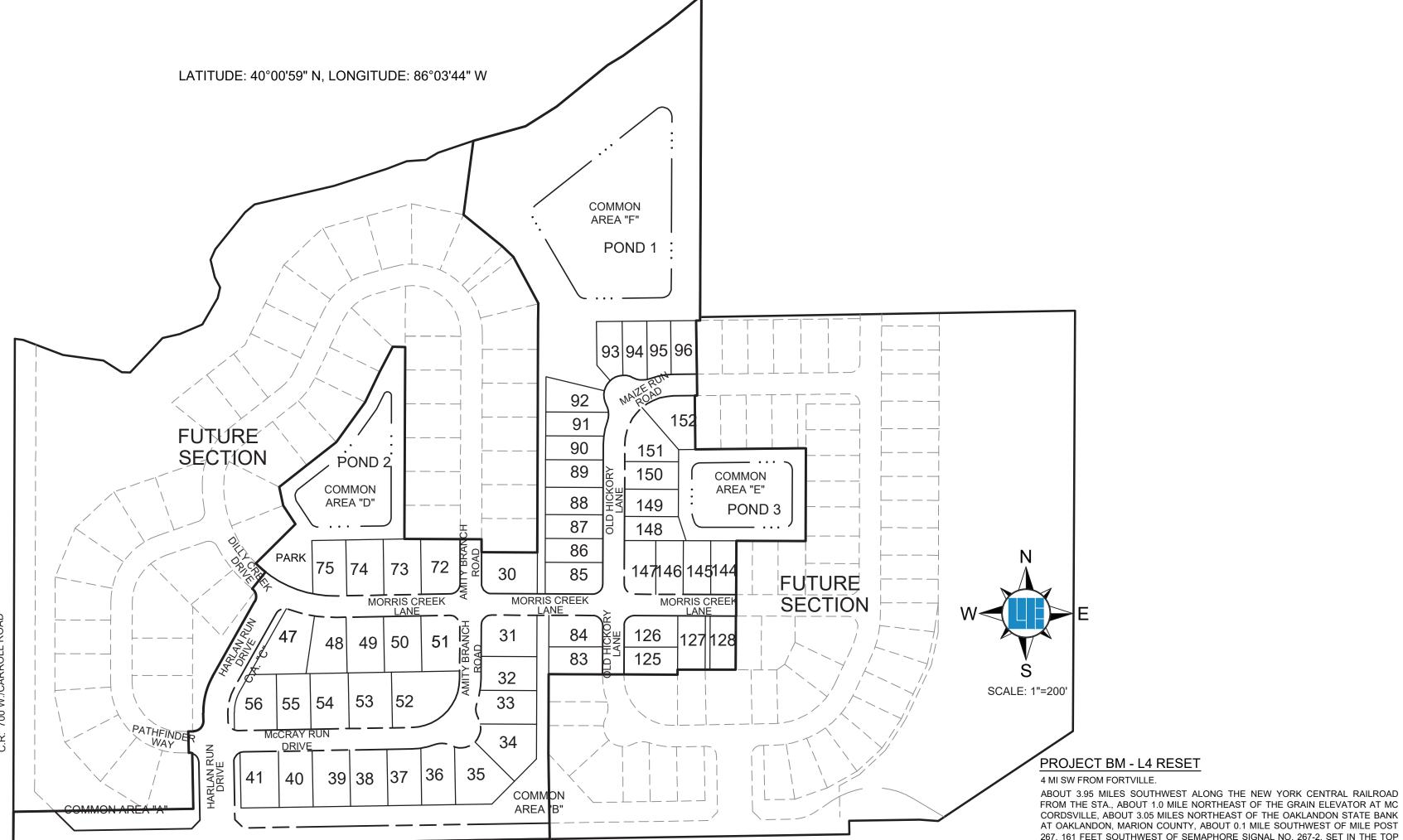
GENERAL NOTES:

- THE CONTRACTOR SHALL BE RESPONSIBLE FOR OBTAINING, OR VERIFYING THAT ALL PERMITS AND APPROVALS ARE OBTAINED FROM THE RESPECTIVE CITY, COUNTY, AND STATE AGENCIES PRIOR TO
- IT SHALL BE THE CONTRACTORS RESPONSIBILITY TO DETERMINE THE EXACT LOCATIONS OF ALL EXISTING UTILITIES IN THE VICINITY OF THE CONSTRUCTION AREA PRIOR TO STARTING
- 3) IT SHALL BE THE CONTRACTORS RESPONSIBILITY TO NOTIFY AND COORDINATE CONSTRUCTION
- ALL QUANTITIES ARE ESTIMATES AND SHALL BE CONFIRMED BY THE BIDDING CONTRACTORS
- OCCUPATIONAL SAFETY AND HEALTH ADMINISTRATION (OSHA) STANDARDS FOR EXCAVATIONS
- EXCAVATIONS EXCEEDING TWENTY (20) FEET IN DEPTH REQUIRE A TRENCH SAFETY SYSTEM DESIGNED BY A REGISTERED PROFESSIONAL ENGINEER.
- IT SHALL BE THE RESPONSIBILITY OF THE DEVELOPER AND CONTRACTOR TO MAINTAIN QUALITY
- TEMPORARY TRAFFIC CONTROL DURING CONSTRUCTION TO CONFORM TO APPLICABLE LOCAL STANDARDS.
- 9) THE ENGINEER AND/OR OWNER DISCLAIM ANY ROLE IN THE CONSTRUCTION MEANS AND METHODS ASSOCIATED WITH THE PROJECT AS SET FORTH IN THESE PLANS. 10) ANY FIELD TILES ENCOUNTERED DURING EXCAVATION SHALL BE REPAIRED AND CONNECTED TO
- 11) IT SHALL BE THE RESPONSIBILITY OF THE DEVELOPER TO CONFIRM THAT ALL LANDSCAPE REQUIREMENTS ARE MET AND CONFORM TO APPLICABLE LOCAL STANDARDS.
- 12) THE SITE DOES LIE IN A SPECIAL FLOOD HAZARD AREA AS ESTABLISHED BY THE FEDERAL EMERGENCY MANAGEMENT AGENCY - NATIONAL FLOOD INSURANCE PROGRAM, WHEN PLOTTED BY SCALE ON FLOOD INSURANCE RATE MAP #18059C0018D, DATED DECEMBER 4, 2007.
- 13) BEARINGS, DIMENSIONS AND EASEMENTS ARE SHOWN FOR REFERENCE ONLY. SEE RECORD SURVEYS & PLAT FOR EXACT INFORMATION.
- 14) THIS SITE DOES CONTAIN WETLANDS AS SHOWN ON THE U.S. DEPARTMENT OF THE INTERIOR FISH AND WILDLIFE SERVICE; HANCOCK COUNTY, INDIANA, NATIONAL WETLANDS INVENTORY MAP. NO WETLANDS ARE IMPACTED BY THIS DEVELOPMENT.
- 15) ALL WATER MAINS, HYDRANTS, AND WATER VALVES SHALL BE INSPECTED AND SHALL COMPLY WITH BACKFILL, BEDDING, AND THRUST BLOCK REQUIREMENTS PER CITIZENS ENERGY GROUP DETAIL

CONSTRUCTION PLANS FOR

CREEKSIDE SECTION 1

CR 750 N & CR 700W McCORDSVILLE, IN 46055



SITE MAP

LAND DESCRIPTION


ENGINEERS, INC. PROJECT NUMBER W240553 ON ______(ALL REFERENCE TO MONUMENTS AND COURSES HEREIN ARE AS SHOWN ON SAID PLAT OF SURVEY), MORE PARTICULARLY DESCRIBED

BEGINNING AT THE SOUTHWEST CORNER OF SAID NORTHWEST QUARTER, MARKED BY A BRASS PLUG; THENCE ALONG THE WEST LINE THEREOF NORTH 00 DEGREES 10 MINUTES 55 SECONDS EAST 90.02 FEET; THENCE NORTH 89 DEGREES 05 MINUTES 14 SECONDS EAST 452.15 FEET; THENCE NORTH 01 DEGREE 00 MINUTES 21 SECONDS WEST 139.23 FEET; THENCE 9.21 FEET ALONG A NON TANGENT CURVE TO THE LEFT HAVING A RADIUS OF 25.00 FEET AND SUBTENDED BY A CHORD BEARING NORTH 80 DEGREES 27 MINUTES 21 SECONDS WEST 9.15 FEET; THENCE NORTH 01 DEGREE 00 MINUTES 21 SECONDS WEST 54.00 FEET: THENCE NORTH 88 DEGREES 59 MINUTES 39 SECONDS EAST 13.00 FEET: THENCE 39.27 FEET ALONG A CURVE TO THE LEFT HAVING A RADIUS OF 25.00 FEET AND SUBTENDED BY A CHORD BEARING NORTH 43 DEGREES 59 MINUTES 39 SECONDS EAST 35.36 FEET: THENCE NORTH 01 DEGREE 00 MINUTES 21 SECONDS WEST 20.14 FEET: THENCE 95.99 FEET ALONG A CURVE TO THE RIGHT HAVING A RADIUS OF 181.00 FEET AND SUBTENDED BY A CHORD BEARING NORTH 14 DEGREES 11 MINUTES 14 SECONDS EAST 94.87 FEET; THENCE NORTH 29 DEGREES 06 MINUTES 26 SECONDS WEST 32.46 FEET: THENCE NORTH 38 DEGREES 24 MINUTES 19 SECONDS EAST 54.00 FEET: THENCE 32.67 FEET ALONG A NON TANGENT CURVE TO THE RIGHT HAVING A RADIUS OF 278.00 FEET AND SUBTENDED BY A CHORD BEARING NORTH 48 DEGREES 13 MINUTES 41 SECONDS WEST AND A DISTANCE OF 32.65 FEET: THENCE NORTH 45 DEGREES 08 MINUTES 18 SECONDS EAST 140.00 FEET; THENCE NORTH 33 DEGREES 12 MINUTES 17 SECONDS WEST 55.77 FEET; THENCE NORTH 11 DEGREES 41 MINUTES 03 SECONDS WEST 47.28 FEET; THENCE 123.68 FEET; THENCE NORTH 25 DEGREES 50 MINUTES 46 SECONDS EAST 85.00 FEET; THENCE NORTH 27 DEGREES 26 MINUTES 20 SECONDS EAST 70.19 FEET; THENCE SOUTH 89 DEGREES 47 MINUTES 01 SECOND FAST 31 54 FEFT. THENCE SOUTH 00 DEGREES 12 MINUTES 59 SECONDS WEST 482 89 FEFT. THENCE SOUTH 89 DEGREES 47 MINUTES 01 SECOND FAST 194 00 FEFT. THENCE SOUTH 00 DEGREES 12 MINUTES 59 SECONDS WEST 32.47 FEET; THENCE SOUTH 89 DEGREES 47 MINUTES 01 SECOND EAST 140.00 FEET; THENCE NORTH 00 DEGREES 12 MINUTES 59 SECONDS EAST 626.51 FEET; THENCE NORTH 28 DEGREES 04 MINUTES 53 SECONDS WEST 132.02 FEET; THENCE NORTH 46 DEGREES 45 MINUTES 05 SECONDS WEST 38.99 FEET; THENCE NORTH 50 DEGREES 50 MINUTES 44 SECONDS WEST 125.34 FEET; THENCE NORTH 07 DEGREES 35 MINUTES 58 SECONDS EAST 187.51 FEET TO THE CENTERLINE OF THE JAMES SCHULTZ DITCH; THENCE ALONG SAID CENTERLINE THE FOLLOWING SIX (6) COURSES:

- 240 N MERIDIAN STREET, 2ND FLOOR, RM 280

 - (4) THENCE NORTH 58 DEGREES 33 MINUTES 33 SECONDS EAST 45.36 FEET;
 - (5) THENCE NORTH 53 DEGREES 37 MINUTES 48 SECONDS EAST 140.61 FEET;
 - (6) THENCE NORTH 50 DEGREES 58 MINUTES 31 SECONDS EAST 107.27 FEET TO THE PERIMETER OF THE PARCEL DESCRIBED IN INSTRUMENT NUMBER 202216574;

THENCE ALONG THE PERIMETER AND THE EXTENSION THEREOF SOUTH 00 DEGREES 14 MINUTES 19 SECONDS WEST 816.48 FEET, PASSING THROUGH FIVE-EIGHTHS INCH DIAMETER REBARS WITH PLASTIC CAPS STAMPED "WEIHE ENGR. 0012" AT 24.00 FEET AND 807.86 FEET; THENCE SOUTH 89 DEGREES 21 MINUTES 26 SECONDS WEST 9.90 FEET; THENCE SOUTH 00 DEGREES 38 MINUTES 34 SECONDS EAST 189.00 FEET; THENCE SOUTH 89 DEGREES 21 MINUTES 26 SECONDS WEST 5.95 FEET; THENCE SOUTH 00 DEGREES 38 MINUTES 34 SECONDS EAST 135.00 FEET; THENCE NORTH 89 DEGREES 21 MINUTES 26 SECONDS EAST 278.23 FEET: THENCE SOUTH 00 DEGREES 12 MINUTES 59 SECONDS WEST 233.72 FEET: THENCE NORTH 89 DEGREES 47 MINUTES 01 SECOND WEST 173.88 FEET: THENCE SOUTH 00 DEGREES 12 MINUTES 59 SECONDS WEST 189.00 FEET: THENCE NORTH 89 DEGREES 47 MINUTES 01 SECOND WEST 0.76 FEET: THENCE SOUTH 00 DEGREES 12 MINUTES 59 SECONDS WEST 135.00 FEET: THENCE NORTH 89 DEGREES 47 MINUTES 01 SECOND WEST 145.73 FEET: THENCE SOUTH 00 DEGREES 12 MINUTES 59 SECONDS WEST 13.00 FEET: THENCE NORTH 89 DEGREES 47 MINUTES 01 SECOND WEST 324.00 FEET; THENCE SOUTH 00 DEGREES 12 MINUTES 59 SECONDS WEST 199.95 FEET; THENCE SOUTH 00 DEGREES 54 MINUTES 46 SECONDS EAST 214.29 FEET TO THE SOUTH LINE OF SAID NORTHWEST QUARTER: THENCE ALONG SAID SOUTH LINE SOUTH 89 DEGREES 05 MINUTES 14 SECONDS WEST 1348.73 FEET TO THE POINT OF BEGINNING. CONTAINING 34.88 ACRES, MORE OR LESS.



SHEET NO.

EXISTING CONDITIONS AND DEMOLITION PLAN STORMWATER POLLUTION PREVENTION PLAN PHASE II SWPPP SPECIFICATIONS & DETAILS DEVELOPMENT PLAN EMERGENCY FLOOD ROUTING PLAN STREET PLAN AND PROFILE INTERSECTION DETAILS ENTRANCE PLAN MAINTENANCE OR TRAFFIC PLAN TRAFFIC CONTROL AND SSD PLAN SANITARY SEWER PLAN AND PROFILE C505-C507 FORCEMAIN PLAN AND PROFILE UNSEWERED SERVICE MAP STORM SEWER PLAN AND PROFILE STORM SEWER DETAILS WATER MAIN PLAN WATER MAIN DETAILS

SITE LOCATION MAP

SHEET INDEX

TITLE SHEET

DESCRIPTION

TOWN OF McCORDSVILLE STANDARDS						
SHEET NO.	DESCRIPTION					
1	DIRECTIONS FOR USE & GENERAL NOTES					
2	RIGHT-OF-WAY SECTIONS & PAVEMENT SPECIFICATIONS					
3	RIGHT-OF-WAY-DETAILS					
4	UTILITY LOCATION GUIDELINES					
5	DRIVE WAYS, SIDEWALKS, AND HANDICAP RAMPS					
6	STORM SEWER STRUCTURE DETAILS					
7	STORM SEWER BEDDING DETAILS AND GENERAL NOTES					
8	SANITARY SEWER SPECIFICATIONS					
9	SANITARY SEWER DETAILS					
10	STORM SEWER LIFT STATION STANDARDS & GUIDELINES					

ELEV. 842.00 (NAVD 88)

ELEV. 844.30 (NAVD 88)

THE CASTING ON THE MARK. MEASURED ELEV. 856.66 (NAVD 88)

RECORD ELEV. 857.00 (NAVD 88)

TBM60 -NORTH BOLT OF A FIRE HYDRANT AT THE SOUTHWEST CORNER OF THE CHRIST PRESBYTERIAN CHURCH, NORTH OF THE NORTHWEST CORNER OF THE

TBM61 -BENCH TIE SET 1.5 FEET ABOVE GRADE ON THE NORTH SIDE OF UTILITY

SOUTH SIDE OF W CR 750 N. APPROXIMATELY 32 FEET SOUTH OF A MAG NAIL

SET IN W CR 750 N AT A SOUTHEASTERLY CORNER OF THE SITE.

OF THE NORTHEAST END OF THE SOUTHEAST HEAD WALL OF RAILROAD

CULVERT NO. 438A, 40 FEET NORTH OF POLE 267/6, 7.5 FEET SOUTHEAST OF THE SOUTHEAST RAIL, AND ABOUT 0.5 FOOT BELOW THE TRACK. NOTE-- THE STAMPING ON THE MARK IS AS FOLLOW - 4L4/L 4, THERE IS AN L STAMPED AFTER THE 1943 AND TWO FIGURE FOURS BETWEEN MARK AND U.S. COAST OF

POLE NUMBER 81-281-HA, LOCATED AT THE SOUTHEAST CORNER OF W CR 750 N ELEV. 842.01 (NAVD 88) TBM62 -MAG NAIL SET AT THE TOP OF A RIGHT-OF-WAY MONUMENT ON THE

FBM200739 -TOP OF 2.5 INCH METAL DOME ON CONCRETE CORNER POST ON THE NORTH SIDE OF WEST COUNTY ROAD 800 NORTH, APPROXIMATELY 58 FEET

ELEV. 851.01 (NAVD 88) TBM200484 -CUT "X" SET ON THE SOUTHEAST FLANGE BOTH OF A FIRE HYDRANT ON THE SOUTHWEST SIDE OF THE STUB STREET EAGLES NEST LANE.

SOUTH AND 50 FEET WEST OF THE SOUTHWEST CORNER OF THE HOUSE AT

TBM200485 -CUT "X" SET ON THE SOUTHEAST FLANGE BOTH OF A FIRE HYDRANT ON THE WEST SIDE OF THE STUB STREET EAGLES NEST LANE. APPROXIMATELY 2 FEET WEST AND 128 FEET NORTH OF THE SOUTHEAST CORNER OF THE EAST ELEV. 845.22 (NAVD 88)

TBM200488 -SOUTH RIM OF A SANITARY SEWER MANHOLE LID ON THE EAST SIDE OF EAGLES NEST LANE, APPROXIMATELY 5 FEET EAST AND 13 FEET NORTH FEET OF THE SOUTHEAST CORNER OF THE EAST STUB SIDWALK. ELEV. 842.71 (NAVD 88)

PLANS PREPARED FOR

900 E 96TH STREET, SUITE 100 INDIANAPOLIS, IN 46240 TELEPHONE: (858) 204-7152 CONTACT PERSON: CAITLIN DOPHER EMAIL: CDOPHER@DREESHOMES.COM

PLANS PREPARED BY

10505 N. COLLEGE AVE. TELEPHONE: (317) 846-6611 CONTACT PERSON: RICK M. ELLIS 811 or 800-382-5544 EMAIL: ELLISR@WEIHE.NET



DUANE A. SHARRER P.E. #89025

S

W24.0553-1

TOWN OF MCCORDSVILLE PUBLIC WORKS ATTENTION: RON CRIDER 6280 W 800 MCCORDSVILLE, IN 46055 317-335-3493

rcrider@mccordsville.org MCCORDSVILLE FIRE DEPARTMENT 7580 N FORM STREET FORTVILLE, IN 46055 317-335-9236

OPERATING AUTHORITIES

TOWN OF MCCORDSIVILLE

ATTENTION: RYAN CRUM

MCCORDSVILLE, IN 46055

TOWN OF MCCORDSVILLE

MCCORDSVILLE, IN 46055

mwitsman@mccordsville.org

ATTENTION: MARK WITSMAN

rcrum@mccordsville.org

ENGINEERING DEPT.

6280 W 800 N

317-335-3604

6280 W 800 N

317-335-3604

PLANNING & BUILDING DEPT

INDOT - GREENFIELD SUBDISTRICT 32 S BROADWAY

GREENFIELD, IN 46140

vcockrum@indot.in.gov

855-463-6848

HANCOCK COUNTY SURVEYOR'S OFFICE CENTERPOINT ENERGY (GAS) ATTENTION: CHAD COUGHENOUR 111 S AMERICAN LEGION PLACE, SUITE 171 16000 ALLISONVILLE RD GREENFIELD, IN 46140 317-477-1150 hcan-surveyor@hancockin.gov

ATTENTION: SANDRA CASEY

sandra.casey@centerpointenergy.com

ATTENTION: MATT STRINGER

NOBLESVILLE, IN 46060

317-776-5532

317-774-3384

COMCAST CABLE

5330 E 65TH STREET

AT&T (TELEPHONE)

INDIANAPOLIS, IN 46220

INDIANAPOLIS, IN 46220

HANCOCK COUNTY HIGHWAY DEPT. ATTENTION: GARY POOL 921 W OSAGE ST GREENFIELD, IN 46140 317-477-1130

NINESTAR CONNECT (ELECTRIC) ATTENTION: ERIC MEYER 2243 E MAIN STREET GREENFIELD, IN 46140 317-323-2074

317-252-4222 emeyer@ninestarconnect.com CITIZENS ENERGY GROUP / CWA AUTHORITY, INC. (WATER) ATTENTION: BRAD HOSTETLER 2150 DR. MARTIN LUTHER KING JR. STREET

INDIANAPOLIS, IN 46202 bhostetler@citizensenergygroup.com

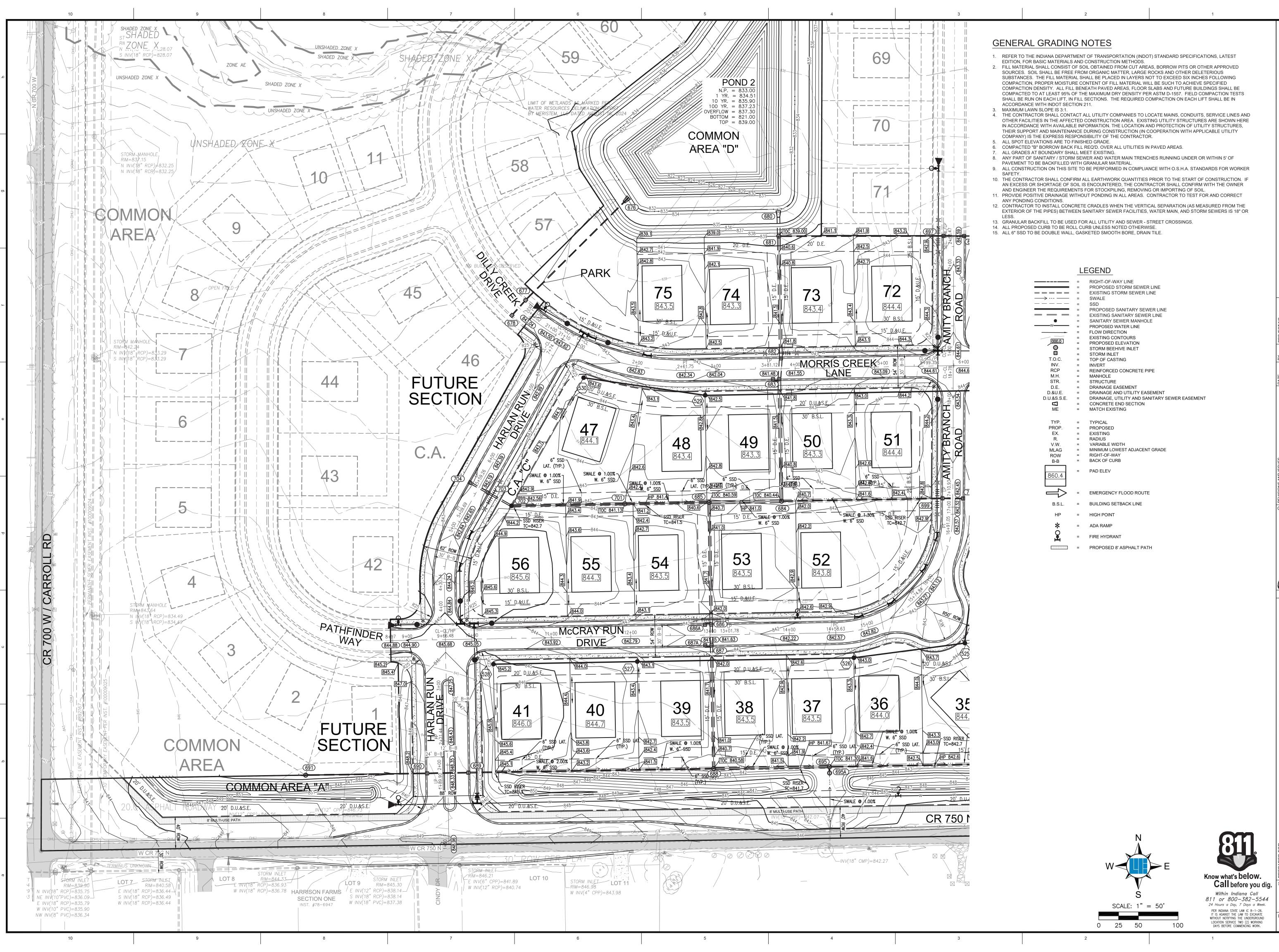
> CSX TRANSPORTAION, INC. 2150 DR. MARTIN LUTHER KING JR. STREET 500 WATER ST., 12TH FLOOR, JACKSONVILLE, FL 32202

PART OF THE NORTHWEST QUARTER OF SECTION 26, TOWNSHIP 17 NORTH, RANGE 5 EAST OF THE SECOND PRINCIPAL MERIDIAN IN VERNON TOWNSHIP, HANCOCK COUNTY, INDIANA BEING PART OF THAT 91.14 ACRE TRACT OF LAND SHOWN ON THE PLAT OF SURVEY OF SAID TRACT CERTIFIED BY JOEL EDWARDS - INDIANA PROFESSIONAL SURVEYOR NUMBER LS22400019 UNDER WEIHE

(1) THENCE NORTH 74 DEGREES 25 MINUTES 54 SECONDS EAST 135.93 FEET;

(2) THENCE NORTH 57 DEGREES 45 MINUTES 30 SECONDS EAST 92.81 FEET;

(3) THENCE NORTH 50 DEGREES 56 MINUTES 27 SECONDS EAST 165.69 FEET;

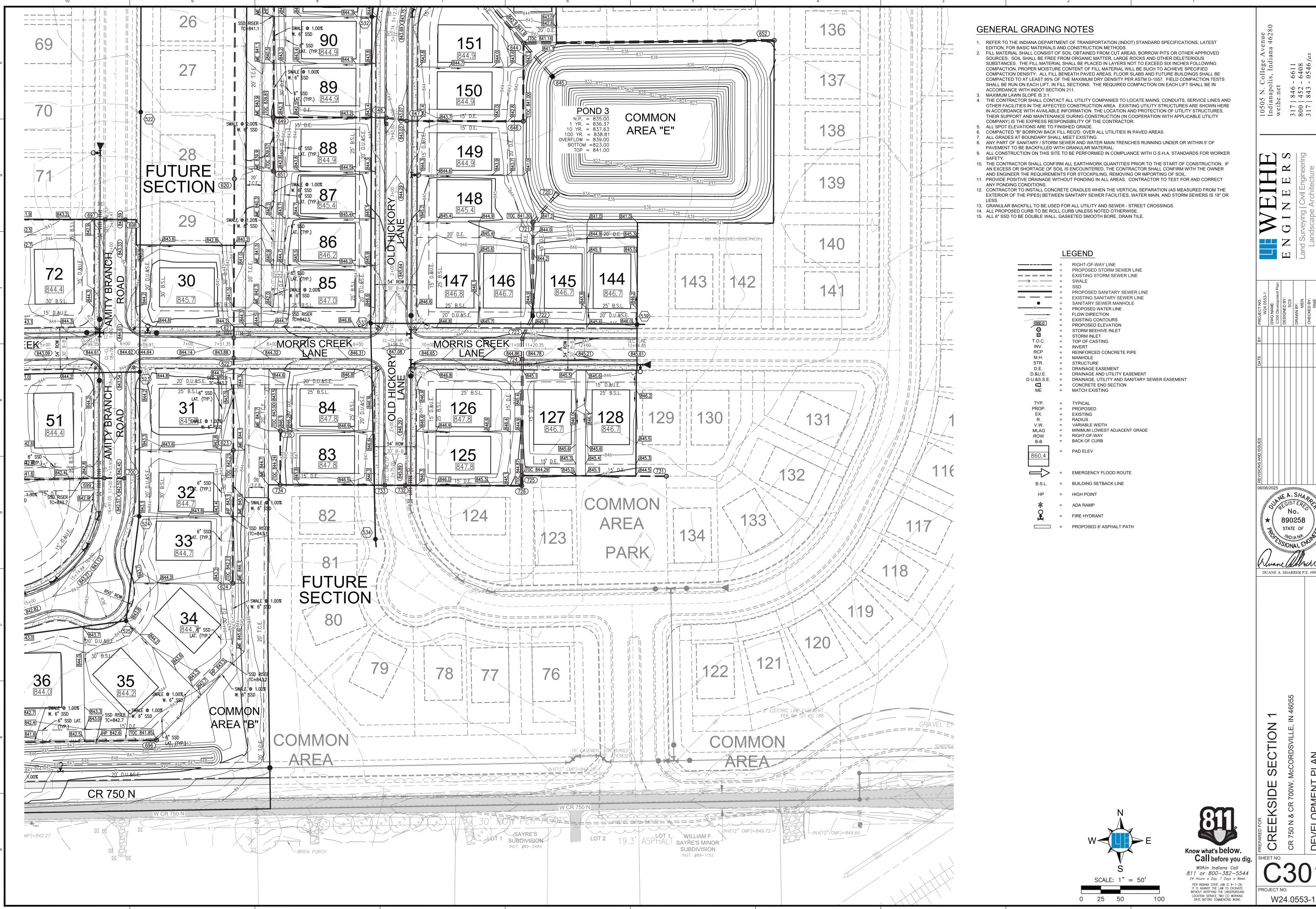


1 1 1

M (T)

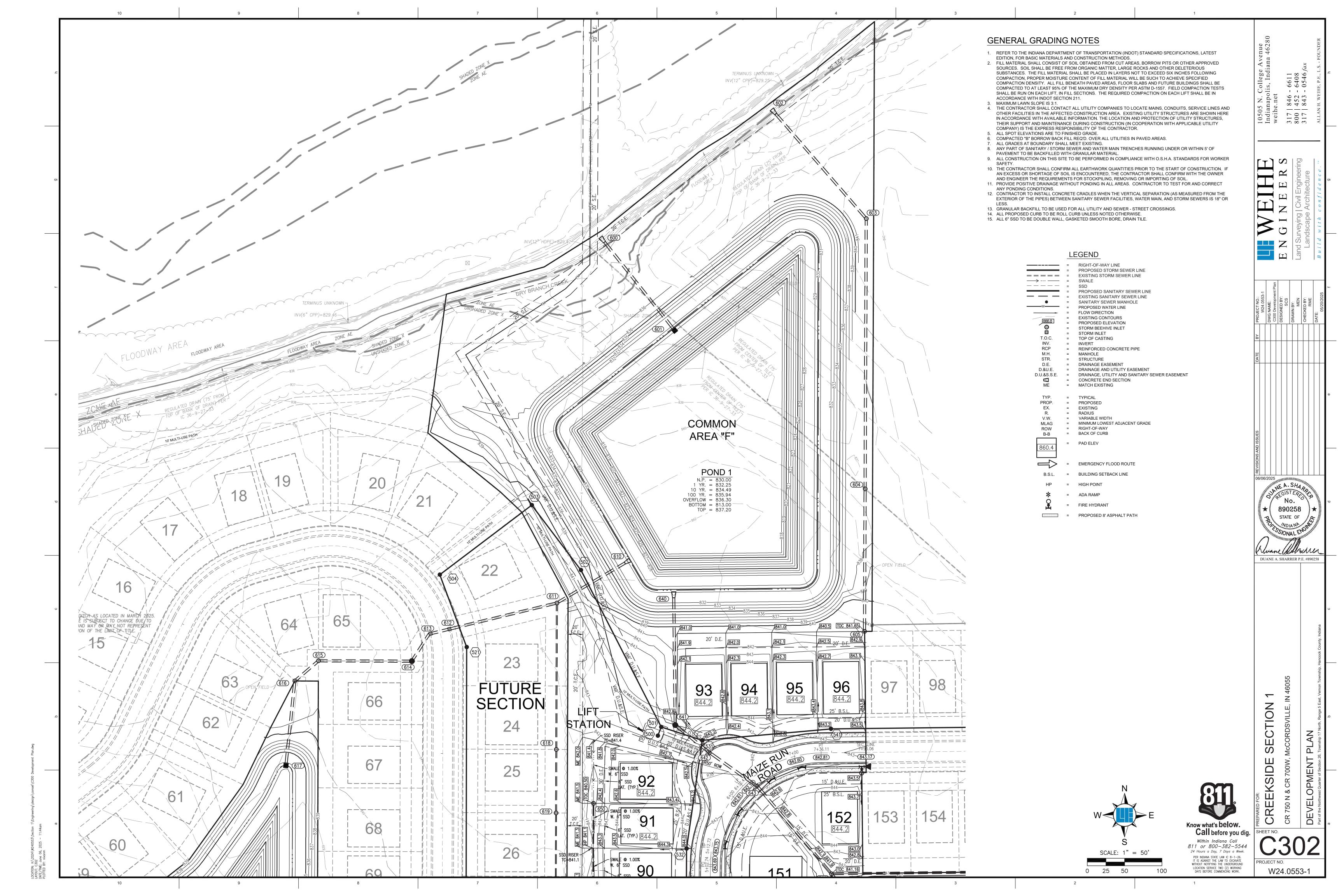
890258 STATE OF DUANE A. SHARRER P.E. #89025

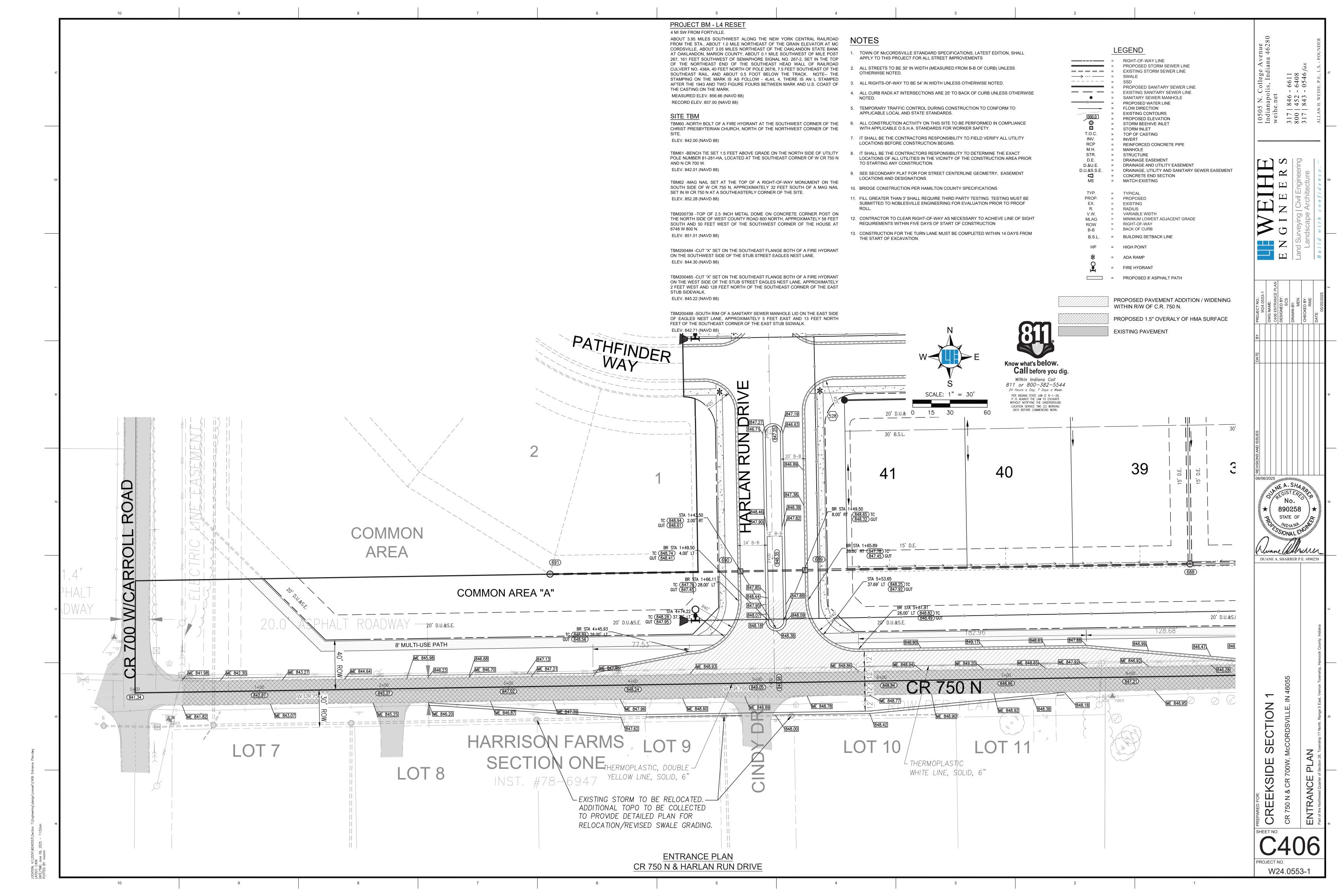
W24.0553-1

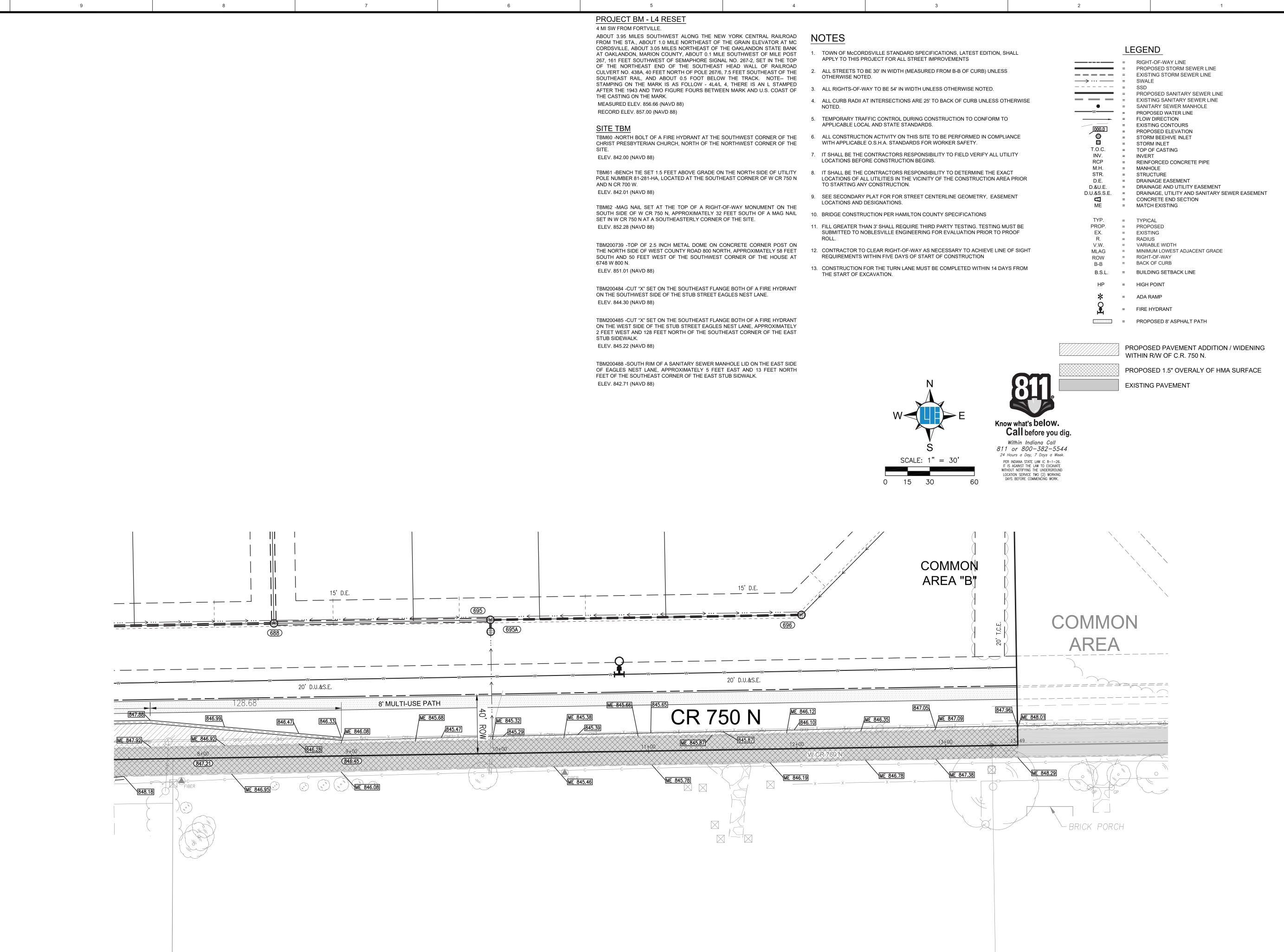


| 846 | 452 | 843

DUANE A. SHARRER P.E. #890258



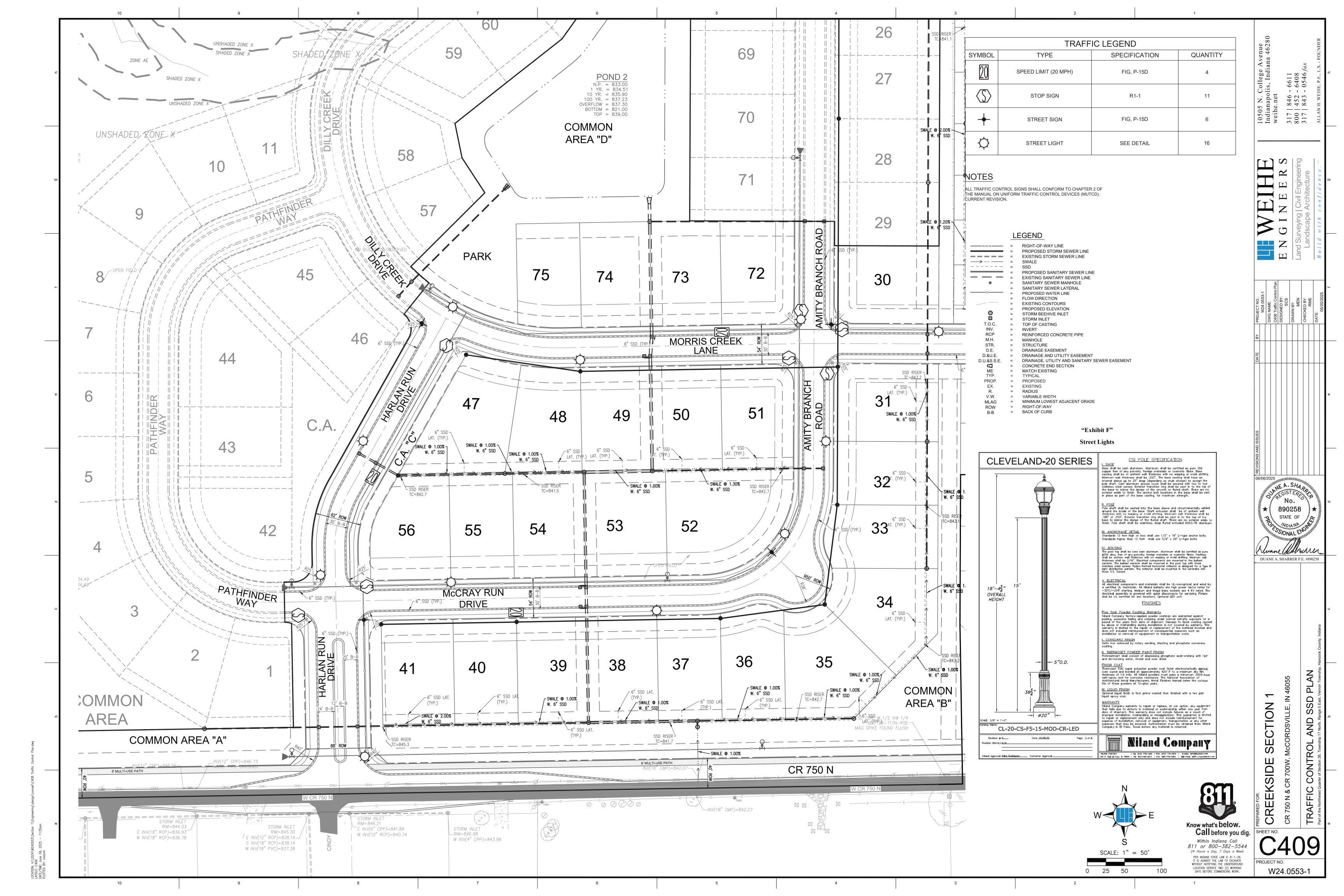


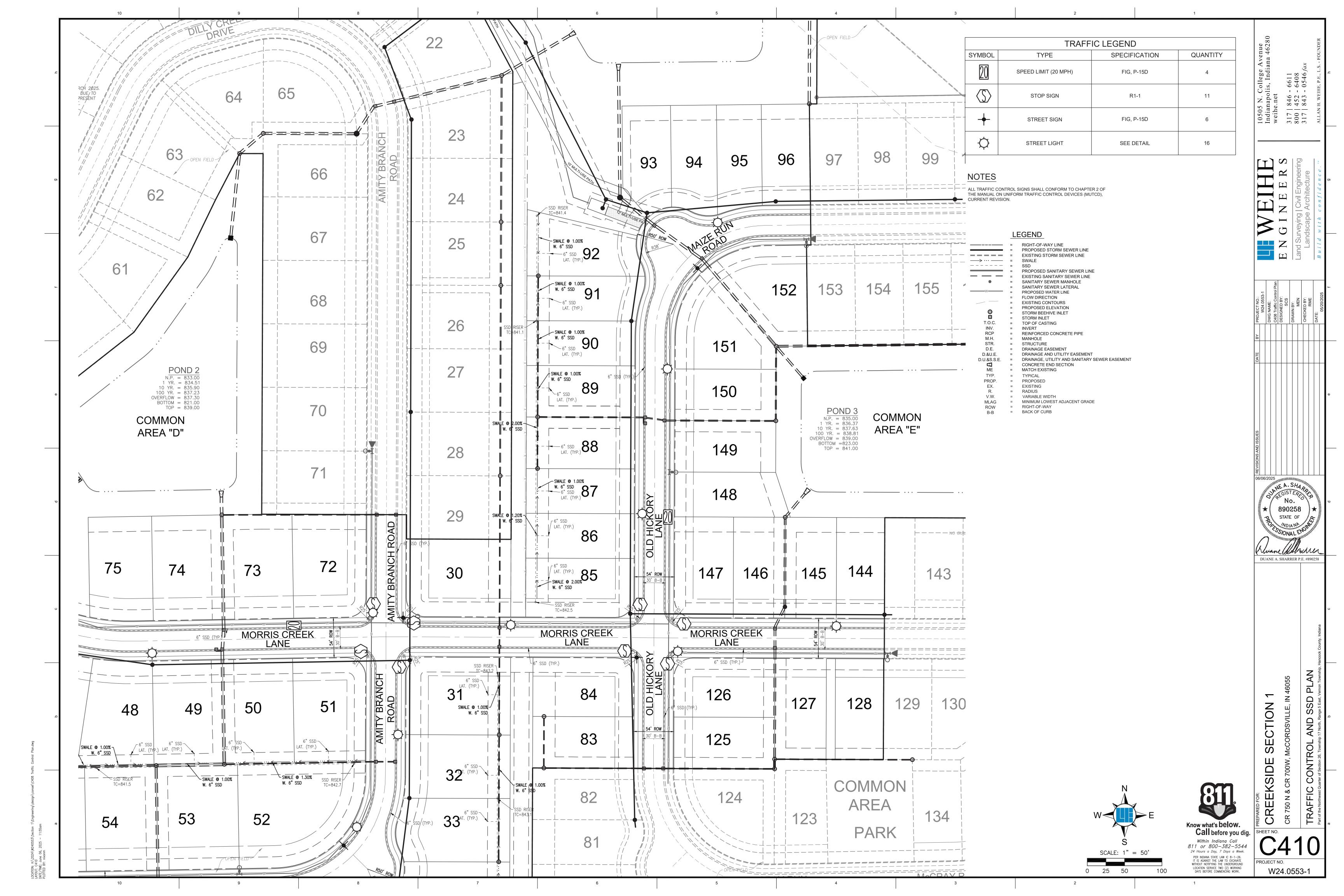


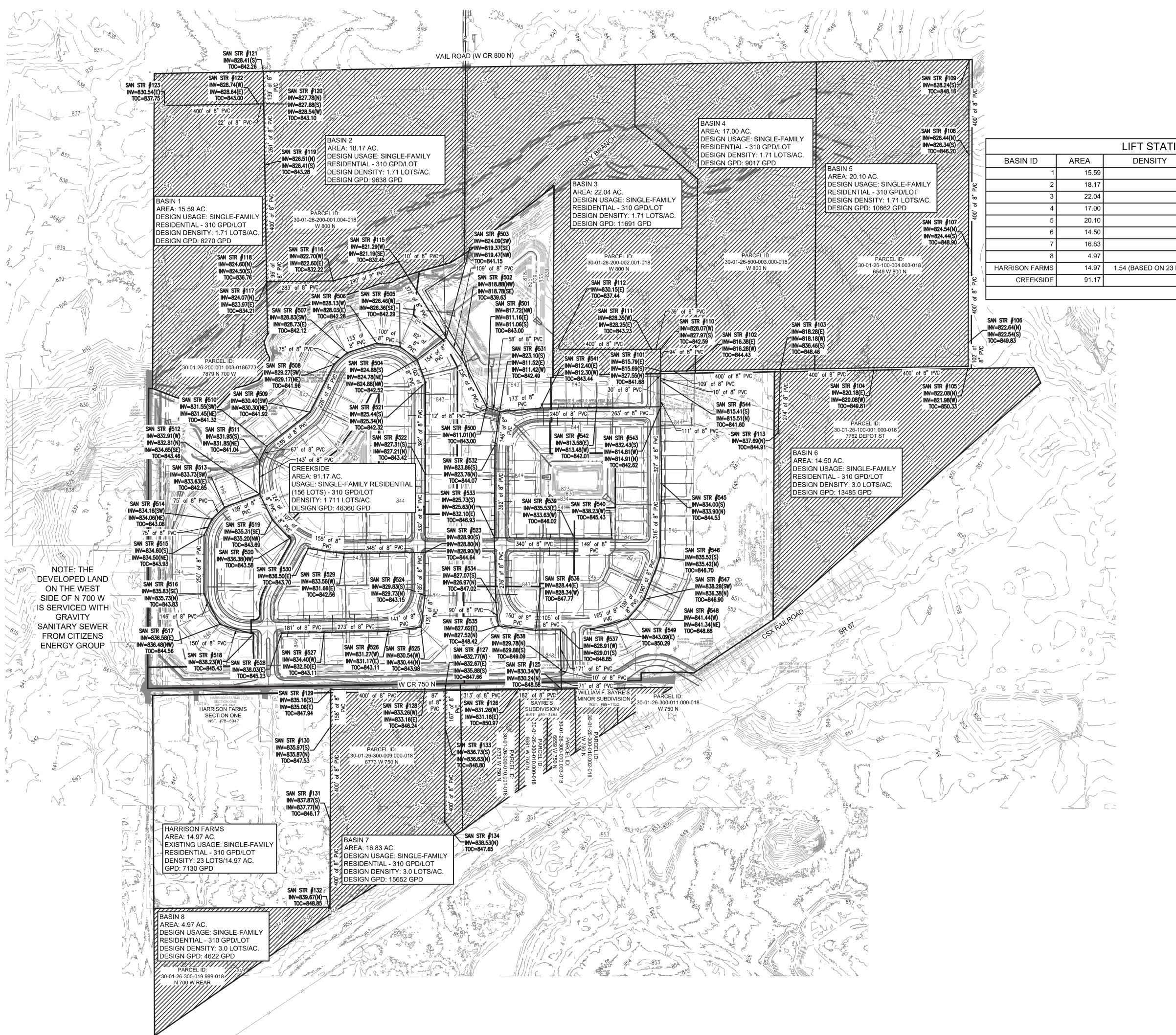
ENTRANCE PLAN CR 750 N & HARLAN RUN DRIVE

DUANE A. SHARRER P.E. #890258

W24.0553-1










	LIFT STATION BASIN SUMMARY TABLE						
BASIN ID	AREA	DENSITY	FLOW RATE (GPD/LOT)	DESIGN GPD	DESIGN GPM		
1	15.59	1.71	310	8269	5.74		
2	18.17	1.71	310	9638	6.69		
3	22.04	1.71	310	11690	8.12		
4	17.00	1.71	310	9017	6.26		
5	20.10	1.71	310	10661	7.40		
6	14.50	3.00	310	13485	9.36		
7	16.83	3.00	310	15652	10.87		
8	4.97	3.00	310	4622	3.21		
HARRISON FARMS	14.97	1.54 (BASED ON 23 LOTS)	310	7130	4.95		
CREEKSIDE	91.17	1.71	310	48360	33.58		
,	•	•	TOTAL	138524	96.20		

	DESIGN GPM		rv	- `	7
)	5.74		╟	\dashv	`
,	6.69			\dashv	ſ
)	8.12			\dashv	
,	6.26			┥	[
l	7.40				ŀ
)	9.36				•
	10.87			>	,
)	3.21				(
)	4.95		18 g	100	ŀ
)	33.58				ſ
	96.20		and the second	i je i	,
		•			
					Т



1 1 1

S RED

Know what's below. Call before you dig. Within Indiana Call 811 or 800—382—5544 24 Hours a Day, 7 Days a Week. PER INDIANA STATE LAW IC 8-1-26. IT IS AGAINST THE LAW TO EXCAVATE WITHOUT NOTIFYING THE UNDERGROUND LOCATION SERVICE TWO (2) WORKING DAYS BEFORE COMMENCING WORK.

SCALE: 1" = 200

100 200

CREEKSIDE W24.0553-1