THIS INSTRUMENT PREPARED BY: STEVEN W. REEVES **HWC ENGINEERING** 

135 N. PENNSYLVANIA STREET, SUITE 2800 INDIANAPOLIS, INDIANA 46204 PHONE: (317) 347-3663 **DEVELOPED BY:** 

PULTE HOMES OF INDIANA, LLC 11590 NORTH MERIDIAN ST., SUITE 530 CARMEL, INDIANA 46032 PHONE: (317) 575-2350

PUD ORDINANCE NAME: Jacobi Legacy Farms PUD Ordinance	
PUD ORDINANCE NUMBER:	

DATED: \_\_

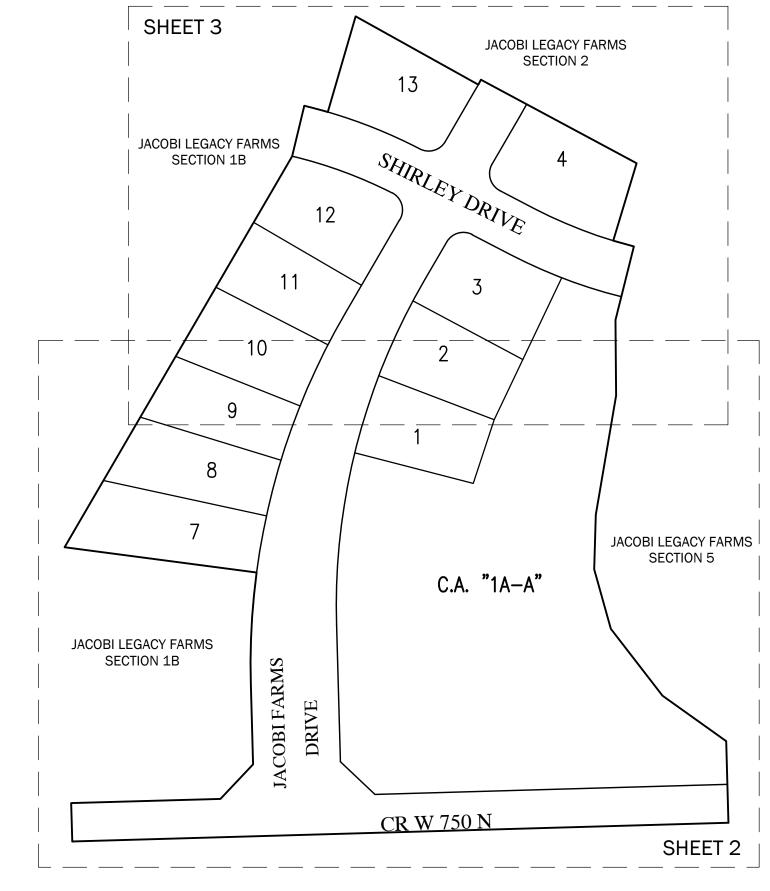
Curve Table								
Curve #	Length	Radius	Chord Length	Chord Bearing	Delta			
C-1 375.20' 675.00'		370.38'	S14°17'18"W	31°50'51"				
C-2	389.09	700.00	384.10'	S14°17'18"W	31°50'51"			
C-3	403.54	726.00'	398.37'	S14°17'18"W	31°50'51"			
C-4	116.25	726.00'	116.12'	S02°57'06"W	9°10'27"			
C-5	30.47	20.00'	27.61'	S73°51'08"W	87°16'49"			
C-6	22.33'	473.00'	22.33'	S74°35'03"E	2*42'19"			
C-7	110.86	473.00'	110.61'	S69°13'20"E	13°25'46"			
C-8	117.19	500.00'	116.92'	S69°13'20"E	13°25'46"			
C-9	123.52	527.00'	123.24'	S69°13'20"E	13°25'46"			
C-10	32.37	20.00'	28.95'	S16°08'52"E	92°43'11"			
C-11	5.76'	373.00'	5.76'	N28°39'32"E	0°53'04"			
C-12	12.99'	373.00'	12.99'	N29°12'52"E	1°59'44"			
C-13	13.93'	400.00'	13.93'	N29°12'52"E	1°59'44"			
C-14	14.87'	427.00'	14.87	N29°12'52"E	1°59'44"			
C-15	30.46	20.00'	27.60'	N73°50'17"E	87°15'06"			
C-16	110.78	473.00'	110.53'	N69°49'01"W	13°25'10"			
C-17	122.34	500.00'	122.04'	N69°31'02"W	14°01'09"			
C-18	128.68	527.00'	128.36'	N69°31'53"W	13°59'26"			
C-19	25.29'	527.00'	25.29'	N75°09'07"W	2°44'59"			
C-20	32.57'	20.00'	29.09'	N16°26'51"W	93°19'10"			

DEVELOPMENT STANDARDS						
	AREA C MEDIUM DENSITY AREA					
SECTION 1A NUMBER OF LOTS	11					
MIN. LOT AREA	7,700 SF					
MIN. LOT WIDTH	62'					
MIN. LOT FRONTAGE	30'					
MIN. FRONT YARD SETBACK	25'					
MIN. SIDE YARD SETBACK	5'					
MIN. BUILDING SEPARATION	10'					
MIN. REAR YARD SETBACK	15'					
MIN. HOME SIZE	1,800 SF (1s) 2,400 SF (2s)					
MIN. GROUND FLOOR LIVING AREA	N/A					
MAX. LOT COVERAGE	55%					
MAX. STRUCTURE HEIGHT	35'					

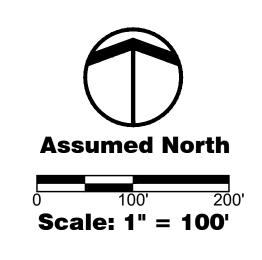
# JACOBI LEGACY FARMS SECTION 1A

### SECONDARY PLAT TOWN OF McCORDSVILLE

VERNON TOWNSHIP, HANCOCK COUNTY, INDIANA (PART OF SECTION 25, TOWNSHIP 17 NORTH, RANGE 5 EAST)



**INSTRUMENT No.:** CABINET: SLIDE: **Assumed North** Vicinity Map



**INSTRUMENT No.:** 

**CABINET** 

Site Map

SEE SHEET 4 FOR LAND DESCRIPTION

DENOTES 4"x4" CONCRETE MONUMENT SET VERTICALLY IN PLACE WITH A 5/8" REBAR WITH CAP STAMPED "HWC

ENGINEERING FIRM #0114" SET FLUSH

STAMPED "S&A FIRM #0008"

RIGHT-OF-WAY LINE

**BOUNDARY LINE** EASEMENT LINE

SETBACK LINE CENTERLINE

SECTION LINE

D.E.

B.S.L.

R/W C.A. S.F. AC

■ DENOTES FOUND 5/8" REBAR 30" LONG WITH CAP

DENOTES FOUND 4"x4" CONCRETE MONUMENT WITH A CROSS CAST IN THE TOP, FLUSH WITH GRADE

LEGEND

**LEGEND** 

LOT NUMBER

S.S.D.&U.E. SANITARY SEWER, DRAINAGE

RIGHT OF WAY COMMON AREA SQUARE FEET ACRES

SEE SHEET 1 FOR CURVE TABLE

SEE SHEET 4 FOR LAND DESCRIPTION

RADIUS

LANDSCAPE EASEMENT

BUILDING SETBACK LINE

DRAINAGE EASEMENT DRAINAGE & UTILITY EASEMENT

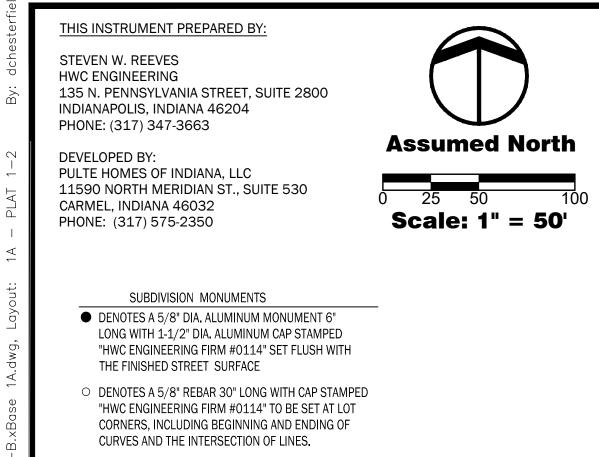
AND UTILITY EASEMENT

SW COR., NE QTR., SEC.25, T17N, R05E

MAG NAIL FOUND

SHEET 1 OF 4

SHEET 2 OF 4



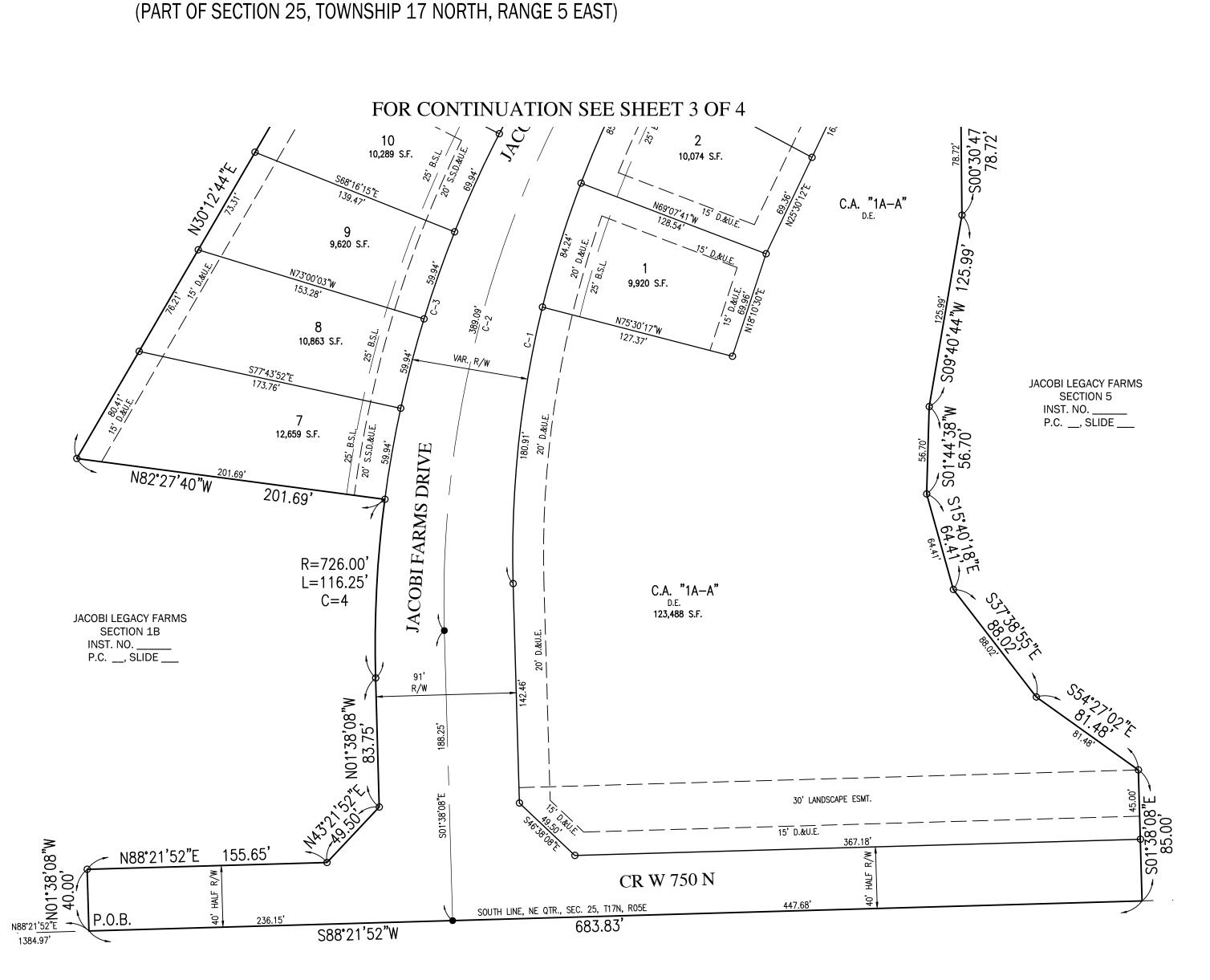
JACOBI LEGACY FARMS

## SECTION 1A

SECONDARY PLAT

### TOWN OF McCORDSVILLE

VERNON TOWNSHIP, HANCOCK COUNTY, INDIANA



THIS INSTRUMENT PREPARED BY:

STEVEN W. REEVES HWC ENGINEERING 135 N. PENNSYLVANIA STREET, SUITE 2800 INDIANAPOLIS, INDIANA 46204 PHONE: (317) 347-3663

**DEVELOPED BY:** PULTE HOMES OF INDIANA, LLC 11590 NORTH MERIDIAN ST., SUITE 530 CARMEL, INDIANA 46032 PHONE: (317) 575-2350

SUBDIVISION MONUMENTS

THE FINISHED STREET SURFACE

DENOTES A 5/8" DIA. ALUMINUM MONUMENT 6" LONG WITH 1-1/2" DIA. ALUMINUM CAP STAMPED "HWC ENGINEERING FIRM #0114" SET FLUSH WITH

O DENOTES A 5/8" REBAR 30" LONG WITH CAP STAMPED "HWC ENGINEERING FIRM #0114" TO BE SET AT LOT CORNERS, INCLUDING BEGINNING AND ENDING OF CURVES AND THE INTERSECTION OF LINES.

■ DENOTES 4"x4" CONCRETE MONUMENT SET VERTICALLY IN PLACE WITH A 5/8" REBAR WITH CAP STAMPED "HWC

ENGINEERING FIRM #0114" SET FLUSH

STAMPED "S&A FIRM #0008"

L.E.

B.S.L.

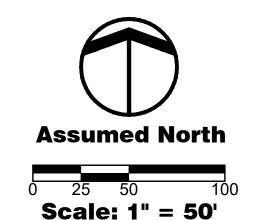
R/W

C.A.

S.F.

AC

DENOTES FOUND 5/8" REBAR 30" LONG WITH CAP




# JACOBI LEGACY FARMS SECTION 1A

### SECONDARY PLAT

### TOWN OF McCORDSVILLE

VERNON TOWNSHIP, HANCOCK COUNTY, INDIANA (PART OF SECTION 25, TOWNSHIP 17 NORTH, RANGE 5 EAST) INSTRUMENT No.: CABINET



LANDSCAPE EASEMENT

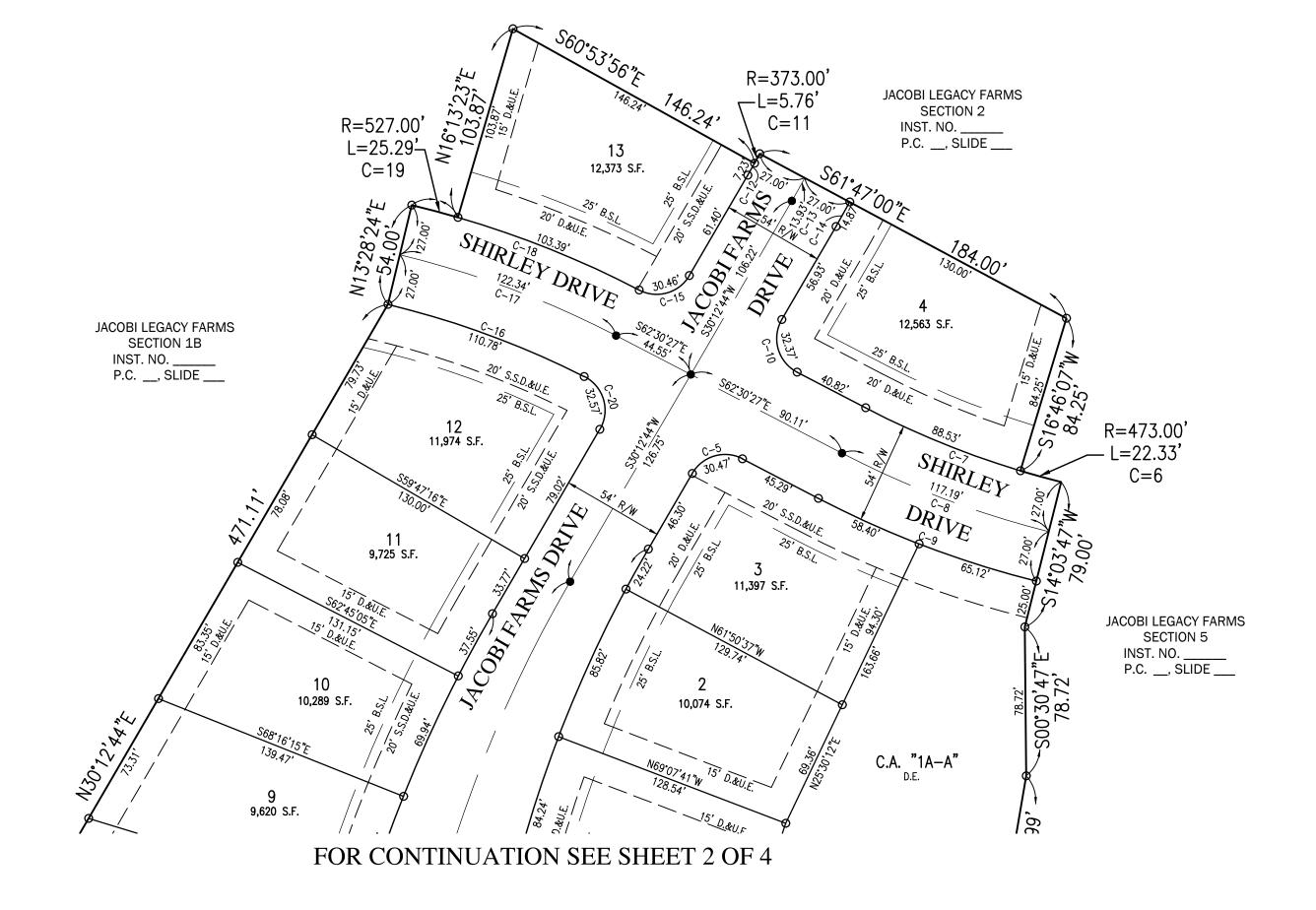
RIGHT OF WAY

COMMON AREA

SQUARE FEET

ACRES **RADIUS** 

**BUILDING SETBACK LINE** 



SEE SHEET 1 FOR CURVE TABLE SEE SHEET 4 FOR LAND DESCRIPTION

SHEET 3 OF 4

### THIS INSTRUMENT PREPARED BY:

STEVEN W. REEVES HWC ENGINEERING 135 N. PENNSYLVANIA STREET, SUITE 2800 INDIANAPOLIS, INDIANA 46204 PHONE: (317) 347-3663

**DEVELOPED BY:** PULTE HOMES OF INDIANA, LLC 11590 NORTH MERIDIAN ST., SUITE 530 CARMEL, INDIANA 46032 PHONE: (317) 575-2350

## JACOBI LEGACY FARMS

# SECTION 1A

### SECONDARY PLAT

VERNON TOWNSHIP, HANCOCK COUNTY, INDIANA (PART OF SECTION 25, TOWNSHIP 17 NORTH, RANGE 5 EAST)

TOWN OF McCORDSVILLE

### LAND DESCRIPTION

A part of the Northeast Quarter of Section 25, Township 17 North, Range 5 East of the Second Principal Meridian, Vernon Township, Hancock County, Indiana, based upon a survey by HWC Engineering, Job Number 2021-064-A, certified by Adam J. Beery, PLS #20700069, more particularly described as follows:

COMMENCING at the southwest corner of said Northeast Quarter, marked by a mag nail; thence North 88 degrees 21 minutes 52 seconds East (bearings based upon Indiana State Plane East Zone Coordinate System) along the south line of said Northeast Quarter a distance of 1384.97 feet to the POINT OF BEGINNING; thence North 01 degrees 38 minutes 08 seconds West a distance of 40.00 feet; thence North 88 degrees 21 minutes 52 seconds East parallel with said south line a distance of 155.65 feet; thence North 43 degrees 21 minutes 52 seconds East a distance of 49.50 feet; thence North 01 degrees 38 minutes 08 seconds West a distance of 83.75 feet to the point of curvature of a curve to the right having a radius of 726.00 feet; thence northerly along said curve an arc distance of 116.25 feet, said curve being subtended by a long chord having a bearing of North 02 degrees 57 minutes 06 seconds East a chord distance of 116.12 feet; thence North 82 degrees 27 minutes 40 seconds West a distance of 201.69 feet; thence North 30 degrees 12 minutes 44 seconds East a distance of 471.11 feet; thence North 13 degrees 28 minutes 24 seconds East a distance of 54.00 feet to the point of curvature of a non—tangent curve to the right having a radius of 527.00 feet; thence easterly along said curve an arc distance of 25.29 feet, said curve being subtended by a long chord having a bearing of South 75 degrees 09 minutes 07 seconds East a chord distance of 25.29 feet; thence North 16 degrees 13 minutes 23 seconds East a distance of 103.87 feet; thence South 60 degrees 53 minutes 56 seconds East a distance of 146.24 feet to the point of curvature of a non-tangent curve to the left having a radius of 373.00 feet; thence northeasterly along said curve an arc distance of 5.76 feet, said curve being subtended by a long chord having a bearing of North 28 degrees 39 minutes 32 seconds East a chord distance of 5.76 feet; thence South 61 degrees 47 minutes 00 seconds East a distance of 184.00 feet; thence South 16 degrees 46 minutes 07 seconds West a distance of 84.25 feet to the point of curvature of a non—tangent curve to the left having a radius of 473.00 feet; thence easterly along said curve an arc distance of 22.33 feet, said curve being subtended by a long chord having a bearing of South 74 degrees 35 minutes 03 seconds East a chord distance of 22.33 feet; thence South 14 degrees 03 minutes 47 seconds West a distance of 79.00 feet; thence South 00 degrees 30 minutes 47 seconds East a distance of 78.72 feet; thence South 09 degrees 40 minutes 44 seconds West a distance of 125.99 feet; thence South 01 degrees 44 minutes 38 seconds West a distance of 56.70 feet; thence South 15 degrees 40 minutes 18 seconds East a distance of 64.41 feet; thence South 37 degrees 38 minutes 55 seconds East a distance of 88.02 feet; thence South 54 degrees 27 minutes 02 seconds East a distance of 81.48 feet; thence South 01 degrees 38 minutes 08 seconds East a distance of 85.00 feet to said south line of said Northeast Quarter; thence South 88 degrees 21 minutes 52 seconds West along said south line a distance of 683.83 feet to the POINT OF BEGINNING, containing 7.952 acres, more or less.

This subdivision consists of 11 lots numbered 1 through 4 and 7 through 13, (all inclusive), together with (1) one Common Area labeled C.A."1A-A", together with streets and easements as shown hereon. The size of the lots and width of streets are shown in feet and decimal parts thereof.

Cross-Reference is hereby made to a survey plat prepared by HWC Engineering. in accordance with Title 865. Article 1. Chapter 12 of the Indiana Administrative Code, recorded as Instrument Number \_\_ in the Office of the Recorder of Hancock County, Indiana.

I further certify that I am a Registered Land Surveyor, licensed in compliance with the laws of the State of Indiana and that the within plat represents a subdivision of the lands surveyed within the cross referenced survey plat, and that to the best of my knowledge and belief there has been no change from the matters of survey revealed by the cross referenced survey on any lines that are common with the new subdivision.

Witness by signature this \_\_\_\_ day of \_\_\_\_, 20 \_\_\_.

STEVEN W. REEVES

Professional Surveyor #20400005 E-Mail: sreeves@hwcengineering.com

I affirm, under the penalties for perjury, that I have taken reasonable care to redact each social security number in this document, unless required by law. STEVEN W. REEVES

ACCEPTANCE OF DEED OF DEDICATION

We, the undersigned PULTE HOMES OF INDIANA, LLC., owners of the real estate shown and described on the plat herein and recorded in the Office of the Recorder of Hancock County, Indiana, do hereby lay off, plat and subdivide, said real estate in accordance with the within plat. We further certify that this plat is made and submitted with our free consent

This subdivision shall be known and designated as Jacobi Legacy Farms, Section 1A. All streets shown and not heretofore dedicated are hereby dedicated to the public.

Dedicated right-of-way in this subdivision consists of 2.33 acres and 1,882 lineal feet as measured along the centerline

The HOA shall be solely responsible for all snow plowing of the internal subdivision streets.

The HOA shall be solely responsible for all landscaping and landscape maintenance within the median. The town of

Front Yard Building Setback Lines are hereby established as shown on this plat, between which lines and the property lines of the street, there shall be erected or maintained no building or structure. A perpetual utility easement is hereby granted to any private or public utility or municipal department, their successors and assigns, within the area shown on the plat and marked "Utility Easement", to install, lay, construct, renew, operate,

maintain and remove conduits, cables, pipes, poles and wires, overhead and underground, with all necessary braces, guys, anchors and other equipment for the purpose of serving the subdivision and other property with telephone, internet, cable ty, electric and gas, sewer and water service as a part of the respective utility systems; also is granted (subject to the prior rights of the public therein or other governing codes and ordinances) the right to use the streets and lots with aerial service wires to serve adjacent lots and street lights, the right to cut down and remove or trim and keep trimmed any trees or shrubs that interfere or threaten to interfere with any of the said private or public utility equipment, and the right is hereby granted to enter upon the lots at all times for all of the purposes aforesaid. No permanent structures, fences, or trees shall be placed on said area as shown on the plat and marked "Utility Easement", but same may be used for gardens, shrubs, landscaping and other purposes that do not then or later interfere with the aforesaid user or the rights herein granted.

In addition, this Deed shall dedicate to the Town of McCordsville, Indiana, any and all sewer infrastructure installed for, by or on behalf of the undersigned, said infrastructure to include but not be limited to the sewer collection system, force main, lift station, or any other component part of the sewer system which serves the subject subdivision.

The right to enforce these provisions by injunction, together with the right to cause the removal, by due process of law, of any structure or part thereof erected, or maintained in violation hereof, is hereby maintained in violation hereof, is hereby dedicated to the Town of McCordsville, Indiana, its assigns or designated agent or representative.

Be it resolved by the McCordsville Town Council, McCordsville, Indiana, that the dedications shown on this plat are hereby approved and accepted this \_\_\_\_ day of \_\_\_\_\_\_, 20\_\_\_\_.

Barry Wood, President

### DRAINAGE COVENANT

Channels, tile drains 8—inch or larger, inlets and outlets of detention and retention ponds, and appurtenances thereto within designated drain easements are extensions of the McCordsville's stormwater drainage system and are the responsibility of the McCordsville Drainage Board and/or the McCordsville Public Works Commissioner. Drainage swales and tile drains less than 8-inch in inside diameter shall be the responsibility of the property owner or homeowner association.

A petition addressed to the McCordsville Drainage Board has been filed in duplicate with the McCordsville Town Engineer, requesting that the subdivision's storm drainage system and its casements be accepted into the regulated drain system. Channels, tile drains 8—inch or larger, inlets and outlets of detention and retention ponds, and appurtenances thereto within designated drain easements are extensions of the McCordsville's stormwater drainage system and are the responsibility of the McCordsville Drainage Board and/or the McCordsville Public Works Commissioner. Drainage swales and tile drains less than 8—inch in inside diameter shall be the responsibility of the property owner or homeowner association. The storm drainage system and its easements that are accepted in to the regulated drainage system are delineated on the plat as Regulated Drainage Easements (RDE's). Regulated Drainage Easements are stormwater easements and drainage rights of way that are hereby dedicated to the public and to McCordsville, Indiana, for the sole and exclusive purpose of controlling surface water and/or for installation, operation, and maintenance of storm sewers and tile drains as defined in McCordsville Stormwater Management Ordinance. These drainage easements are established under authority of the Indiana Drainage Code and the said Board may exercise powers and duties as provided in said code. All other storm drainage easements have not been accepted into the town's system. All drainage improvements performed relative to the conveyance of Stormwater runoff and the perpetual maintenance thereof, with the latter easements, shall be the responsibility of the owner or homeowner association. The McCordsville Drainage Board assumes no responsibility relative to said improvements or the maintenance thereof. This subdivision contains 0 linear feet of open ditches and 0 feet of subsurface drains that will be included in the Town's Regulated Drainage System.

CABINET:	
SLIDE:	

### CERTIFICATE OF OWNERSHIP

We the undersigned, Pulte Homes of Indiana, LLC being the owners of the real estate shown and described herein, do hereby certify that we have laid off, platted and subdivided, and do

hereby lay off, plat and subdivide, said real estate in accordance with the within plat.

**INSTRUMENT No.:** 

Owner/Developer:	
Pulte Homes of Indiana, LLC,	Joseph Marx
an Indiana Limited Liability Company	Vice President of Land Development
11590 North Meridian Street, Suite 530	Indiana Division .
Carmel, Indiana 46032	

I, do hereby certify that the real estate as described shall be known as Jacobi Legacy Farms,

State of Indiana	) ) SS
County of	) 33 )

Before me, the undersigned, a Notary Public in for said county and state, personally appeared Joseph Marx, Vice President of Land Development, Indiana Division, of Pulte Homes of Indiana, LLC, an Indiana Limited Liability Company, and acknowledged the execution of the forgoing

secondary plat, for and on behalf of Pulte Homes of Indiana, LLC
This, 20
Witness my signature and seal this day of day of, 20

ness	my	signature	and	seal	this	day	of .	 	day	of			 20	. <b>_</b> •	
										 Nota	ry Pu	 blic,	 		
										Print	ed No	.——— ime	 		

	,	
	Printed Name	
County of Residence:		
My commission expires:		
TOWN APPROVAL		

<u>McCORDSVILLE</u>	ADVISORY PL	AN COMMISSION	
This is to certify that	this plat has been	approved by the McCordsville	Advisory Plan

This is to certify	y that this pl	at has been	approved b	y the Mo	Cordsville	Advisory	Plan	Commission
the day	of	, 20	, under the	authority	y provided	by:		

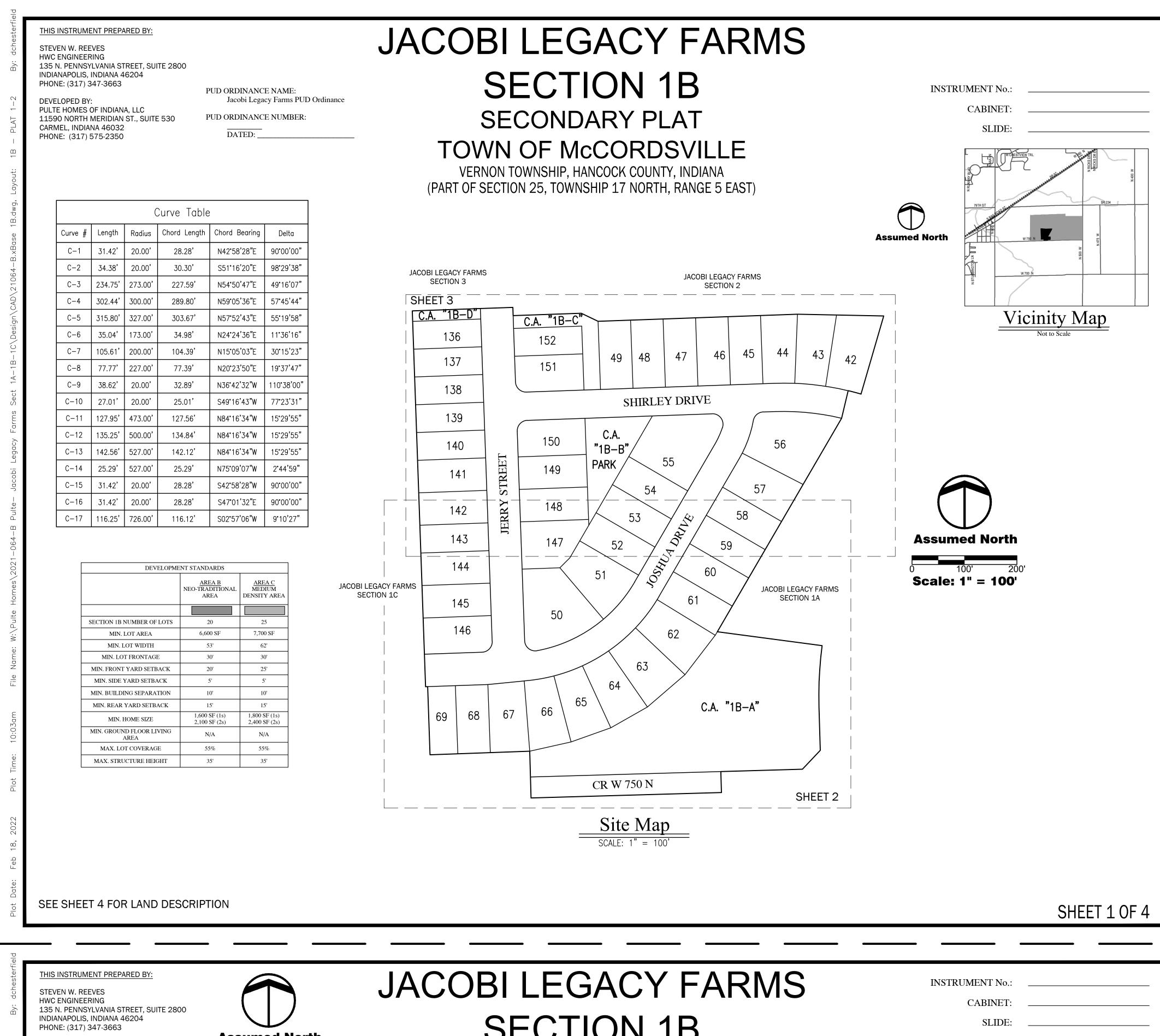
Signature	Signature
Printed Name	 Printed Name

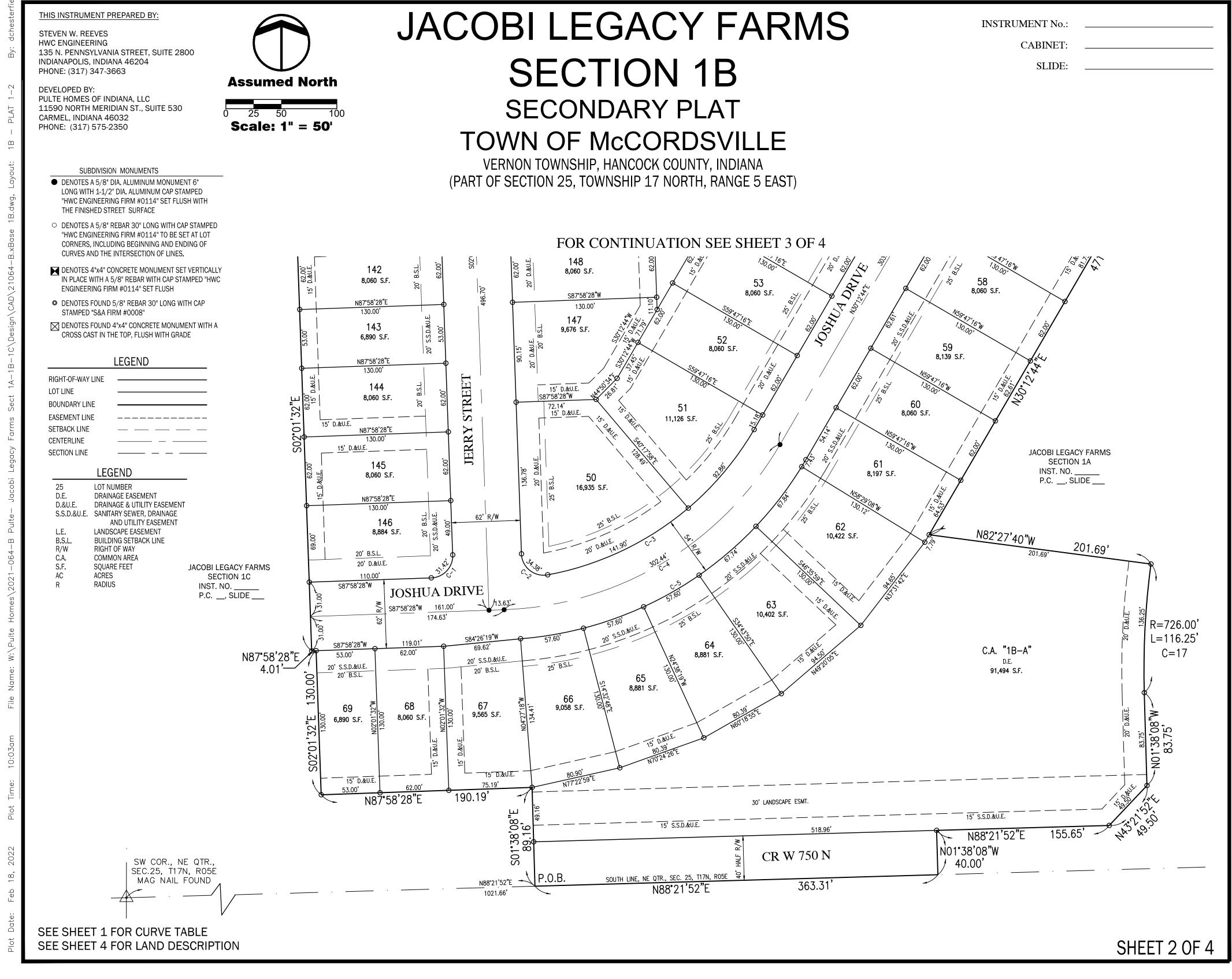
### PUD COVENANTS & OTHER NOTES

amending the Town of McCordsville Zoning Ordinance.

<u> </u>	<del>, 00</del>	<u> </u>	11110	<u>u u</u>	1111111	TIO IL	<u>.                                    </u>				
The	sub iect	tract i	s zoned	Jacob	oi Leaacı	/ Farms	PUD	ORDINANCE	No.	an O	rdinance

Supplementary Declaration — This plat, together with all lots, streets, common areas, and real estate described herein is subject in all respects to the Declaration of Covenants Conditions and Restrictions of Jacobi Legacy Farms set forth on the Plat of Jacobi Legacy Farms recorded with the Recorder of Hancock County, Indiana in Slide \_\_\_\_\_, Cabinet \_\_\_\_, Instrument # . (the "Covenants"), and this constitutes a supplement declaration within the meaning of the covenants.





THIS INSTRUMENT PREPARED BY:

STEVEN W. REEVES HWC ENGINEERING 135 N. PENNSYLVANIA STREET, SUITE 2800 INDIANAPOLIS, INDIANA 46204 PHONE: (317) 347-3663

**DEVELOPED BY:** PULTE HOMES OF INDIANA, LLC 11590 NORTH MERIDIAN ST., SUITE 530 CARMEL, INDIANA 46032 PHONE: (317) 575-2350

SUBDIVISION MONUMENTS

THE FINISHED STREET SURFACE

 DENOTES A 5/8" DIA. ALUMINUM MONUMENT 6" LONG WITH 1-1/2" DIA. ALUMINUM CAP STAMPED "HWC ENGINEERING FIRM #0114" SET FLUSH WITH

O DENOTES A 5/8" REBAR 30" LONG WITH CAP STAMPED

CORNERS, INCLUDING BEGINNING AND ENDING OF

■ DENOTES 4"x4" CONCRETE MONUMENT SET VERTICALLY

IN PLACE WITH A 5/8" REBAR WITH CAP STAMPED "HWC

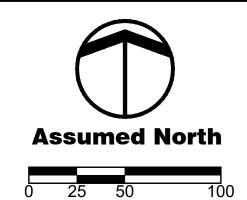
CURVES AND THE INTERSECTION OF LINES.

ENGINEERING FIRM #0114" SET FLUSH

STAMPED "S&A FIRM #0008"

O DENOTES FOUND 5/8" REBAR 30" LONG WITH CAP

"HWC ENGINEERING FIRM #0114" TO BE SET AT LOT



**Scale: 1" = 50'** 

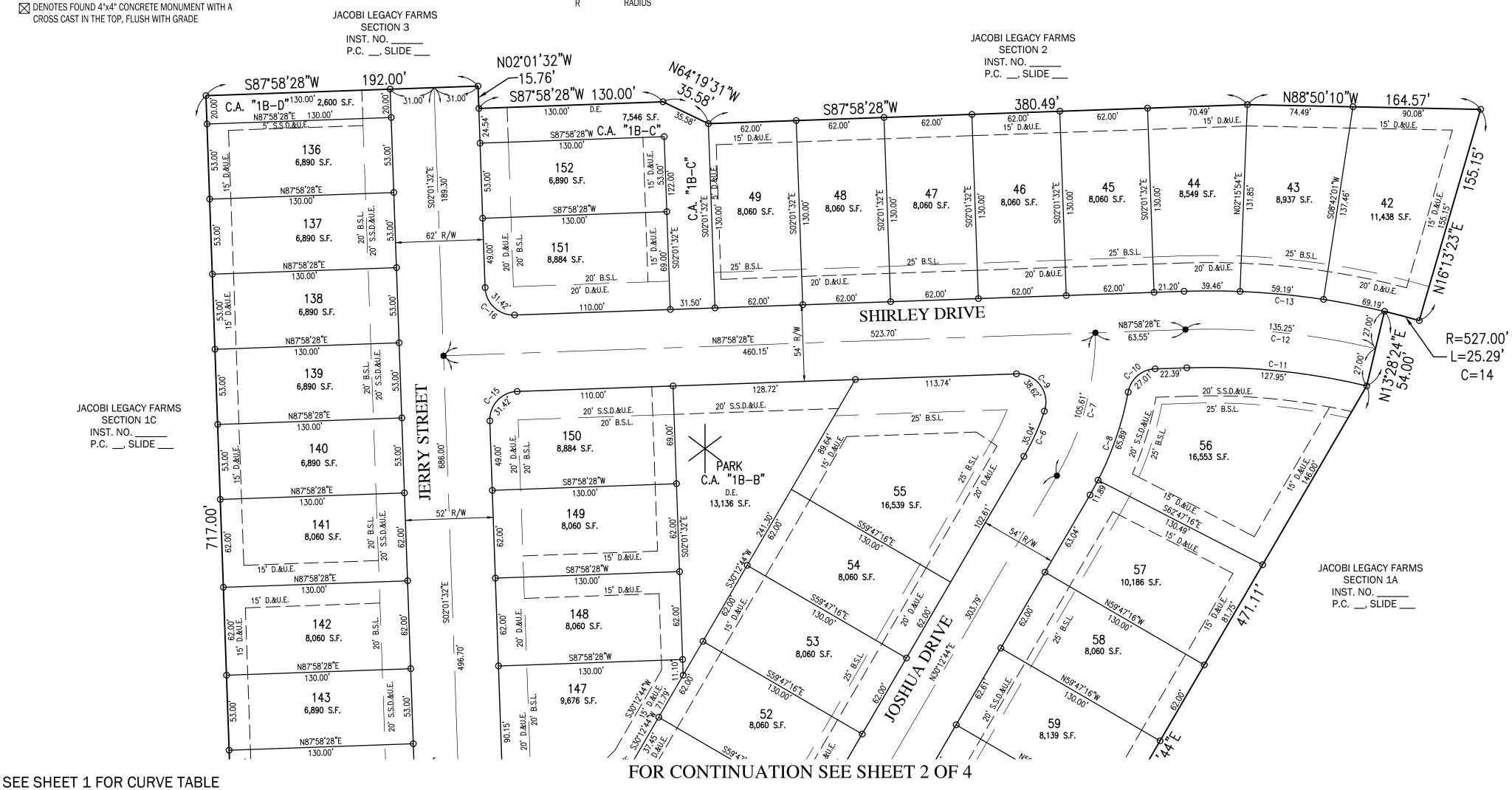
### JACOBI LEGACY FARMS SECTION 1B SECONDARY PLAT

INSTRUMENT No.:	
CABINET:	
SLIDE:	

### TOWN OF McCORDSVILLE

VERNON TOWNSHIP, HANCOCK COUNTY, INDIANA (PART OF SECTION 25, TOWNSHIP 17 NORTH, RANGE 5 EAST)

LEGEND LEGEND LOT NUMBER 25 RIGHT-OF-WAY LINE D.E. DRAINAGE EASEMENT LOT LINE DRAINAGE & UTILITY EASEMENT D.&U.E. SANITARY SEWER, DRAINAGE **BOUNDARY LINE** AND UTILITY EASEMENT EASEMENT LINE LANDSCAPE EASEMENT SETBACK LINE B.S.L. BUILDING SETBACK LINE RIGHT OF WAY R/W CENTERLINE COMMON AREA SECTION LINE SQUARE FEET ACRES RADIUS



THIS INSTRUMENT PREPARED BY:

STEVEN W. REEVES **HWC ENGINEERING** 135 N. PENNSYLVANIA STREET, SUITE 2800 INDIANAPOLIS, INDIANA 46204 PHONE: (317) 347-3663

SEE SHEET 4 FOR LAND DESCRIPTION

**DEVELOPED BY:** PULTE HOMES OF INDIANA, LLC 11590 NORTH MERIDIAN ST., SUITE 530 CARMEL, INDIANA 46032 PHONE: (317) 575-2350

## JACOBI LEGACY FARMS

### SECTION 1B SECONDARY PLAT

### TOWN OF McCORDSVILLE

VERNON TOWNSHIP, HANCOCK COUNTY, INDIANA (PART OF SECTION 25, TOWNSHIP 17 NORTH, RANGE 5 EAST)

### LAND DESCRIPTION

A part of the Northeast Quarter of Section 25, Township 17 North, Range 5 East of the Second Principal Meridian, Vernon Township, Hancock County, Indiana, based upon a survey by HWC Engineering, Job Number 2021-064-A, certified by Adam J. Beery, PLS #20700069, more particularly described as follows:

COMMENCING at the southwest corner of said Northeast Quarter, marked by a mag nail; thence North 88 degrees 21 minutes 52 seconds East (bearings based upon Indiana State Plane East Zone Coordinate System) along the south line of said Northeast Quarter a distance of 1021.66 feet to the POINT OF BÉGINNÍNG; thence continuing North 88 degrees 21 minutes 52 seconds East along said south line a distance of 363.31 feet; thence North 01 degrees 38 minutes 08 seconds West a distance of 40.00 feet; thence North 88 degrees 21 minutes 52 seconds East a distance of 155.65 feet; thence North 43 degrees 21 minutes 52 seconds East a distance of 49.50 feet; thence North 01 degrees 38 minutes 08 seconds West a distance of 83.75 feet to the point of curvature of a curve to the right having a radius of 726.00 feet; thence northerly along said curve an arc distance of 116.25 feet, said curve being subtended by a long chord having a bearing of North 02 degrees 57 minutes 06 seconds East a chord distance of 116.12 feet; thence North 82 degrees 27 minutes 40 seconds West a distance of 201.69 feet; thence North 30 degrees 12 minutes 44 seconds East a distance of 471.11 feet; thence North 13 degrees 28 minutes 24 seconds East a distance of 54.00 feet to the point of curvature of a non-tangent curve to the right having a radius of 527.00 feet; thence easterly along said curve an arc distance of 25.29 feet, said curve being subtended by a long chord having a bearing of South 75 degrees 09 minutes 07 seconds East a chord distance of 25.29 feet; thence North 16 degrees 13 minutes 23 seconds East a distance of 155.15 feet; thence North 88 degrees 50 minutes 10 seconds West a distance of 164.57 feet; thence South 87 degrees 58 minutes 28 seconds West a distance of 380.49 feet; thence North 64 degrees 19 minutes 31 seconds West a distance of 35.58 feet; thence South 87 degrees 58 minutes 28 seconds West a distance of 130.00 feet; thence North 02 degrees 01 minutes 32 seconds West a distance of 15.76 feet; thence South 87 degrees 58 minutes 28 seconds West a distance of 192.00 feet; thence South 02 degrees 01 minutes 32 seconds East a distance of 717.00 feet; thence North 87 degrees 58 minutes 28 seconds East a distance of 4.01 feet; thence South 02 degrees 01 minutes 32 seconds East a distance of 130.00 feet; thence North 87 degrees 58 minutes 28 seconds East a distance of 190.19 feet; thence South 01 degrees 38 minutes 08 seconds East a distance of 89.16 feet to the POINT OF BEGINNING, containing 15.025 acres, more or less.

This subdivision consists of 45 lots numbered 42 through 69 and 136 through 152, (all inclusive), together with (4) four Common Areas labeled C.A."1B-A", C.A."1B-B", C.A."1B-C" and C.A."1B-D", together with streets and easements as shown hereon. The size of the lots and width of streets are shown in feet and decimal parts thereof.

Cross—Reference is hereby made to a survey plat prepared by HWC Engineering. in accordance with Title 865, Article 1, Chapter 12 of the Indiana Administrative Code, recorded as Instrument Number \_\_\_\_ in the Office of the Recorder of Hancock County, Indiana.

I further certify that I am a Registered Land Surveyor, licensed in compliance with the laws of the State of Indiana and that the within plat represents a subdivision of the lands surveyed within the cross referenced survey plat, and that to the best of my knowledge and belief there has been no change from the matters of survey revealed by the cross referenced survey on any lines that are common with the new subdivision.

Witness by signature this \_\_\_\_ day of \_\_\_\_, 20 \_\_\_.

STEVEN W. REEVES Professional Surveyor #20400005

E-Mail: sreeves@hwcengineering.com

I affirm, under the penalties for perjury, that I have taken reasonable care to redact each social security number in this document, unless required by law. STEVEN W. REEVES

ACCEPTANCE OF DEED OF DEDICATION

We, the undersigned PULTE HOMES OF INDIANA, LLC., owners of the real estate shown and described on the plat herein and recorded in the Office of the Recorder of Hancock County, Indiana, do hereby lay off, plat and subdivide, said real estate in accordance with the within plat. We further certify that this plat is made and submitted with our free consent and desires.

This subdivision shall be known and designated as Jacobi Legacy Farms, Section 1B. All streets shown and not heretofore dedicated are hereby dedicated to the public.

Dedicated right-of-way in this subdivision consists of 3.15 acres and 2,595 lineal feet as measured along the centerline

of the road. The HOA shall be solely responsible for all snow plowing of the internal subdivision streets.

lines of the street, there shall be erected or maintained no building or structure.

The HOA shall be solely responsible for all landscaping and landscape maintenance within the median. The town of

Front Yard Building Setback Lines are hereby established as shown on this plat, between which lines and the property

A perpetual utility easement is hereby granted to any private or public utility or municipal department, their successors and assigns, within the area shown on the plat and marked "Utility Easement", to install, lay, construct, renew, operate, maintain and remove conduits, cables, pipes, poles and wires, overhead and underground, with all necessary braces, guys, anchors and other equipment for the purpose of serving the subdivision and other property with telephone, internet, cable tv, electric and gas, sewer and water service as a part of the respective utility systems; also is granted (subject to the prior rights of the public therein or other governing codes and ordinances) the right to use the streets and lots with aerial service wires to serve adjacent lots and street lights, the right to cut down and remove or trim and keep trimmed any trees or shrubs that interfere or threaten to interfere with any of the said private or public utility equipment, and the right is hereby granted to enter upon the lots at all times for all of the purposes aforesaid. No permanent structures, fences, or trees shall be placed on said area as shown on the plat and marked "Utility Easement", but same may be used for gardens, shrubs, landscaping and other purposes that do not then or later interfere with the aforesaid

In addition, this Deed shall dedicate to the Town of McCordsville, Indiana, any and all sewer infrastructure installed for, by or on behalf of the undersigned, said infrastructure to include but not be limited to the sewer collection system, force main, lift station, or any other component part of the sewer system which serves the subject subdivision.

The right to enforce these provisions by injunction, together with the right to cause the removal, by due process of law, of any structure or part thereof erected, or maintained in violation hereof, is hereby maintained in violation hereof, is hereby dedicated to the Town of McCordsville, Indiana, its assigns or designated agent or representative.

Be it resolved by the McCordsville Town Council, McCordsville, Indiana, that the dedications shown on this plat are hereby approved and accepted this \_\_\_ day of \_\_\_\_\_, 20\_\_\_.

Barry Wood, President

### DRAINAGE COVENANT

user or the rights herein granted.

Channels, tile drains 8—inch or larger, inlets and outlets of detention and retention ponds, and appurtenances thereto within designated drain easements are extensions of the McCordsville's stormwater drainage system and are the responsibility of the McCordsville Drainage Board and/or the McCordsville Public Works Commissioner. Drainage swales and tile drains less than 8-inch in inside diameter shall be the responsibility of the property owner or homeowner association.

A petition addressed to the McCordsville Drainage Board has been filed in duplicate with the McCordsville Town Engineer, requesting that the subdivision's storm drainage system and its casements be accepted into the regulated drain system. Channels, tile drains 8—inch or larger, inlets and outlets of detention and retention ponds, and appurtenances thereto within designated drain easements are extensions of the McCordsville's stormwater drainage system and are the responsibility of the McCordsville Drainage Board and/or the McCordsville Public Works Commissioner. Drainage swales and tile drains less than 8—inch in inside diameter shall be the responsibility of the property owner or homeowner association. The storm drainage system and its easements that are accepted in to the regulated drainage system are delineated on the plat as Regulated Drainage Easements (RDE's). Regulated Drainage Easements are stormwater easements and drainage rights of way that are hereby dedicated to the public and to McCordsville, Indiana, for the sole and exclusive purpose of controlling surface water and/or for installation, operation, and maintenance of storm sewers and tile drains as defined in McCordsville Stormwater Management Ordinance. These drainage easements are established under authority of the Indiana Drainage Code and the said Board may exercise powers and duties as provided in said code. All other storm drainage easements have not been accepted into the town's system. All drainage improvements performed relative to the conveyance of Stormwater runoff and the perpetual maintenance thereof, with the latter easements, shall be the responsibility of the owner or homeowner association. The McCordsville Drainage Board assumes no responsibility relative to said improvements or the maintenance thereof. This subdivision contains 0 linear feet of open ditches and 0 feet of subsurface drains that will be included in the Town's Regulated Drainage System.

**CABINET** 

INSTRUMENT No.

SHEET 3 OF 4

### CERTIFICATE OF OWNERSHIP

We the undersigned, Pulte Homes of Indiana, LLC being the owners of the real estate shown and described herein, do hereby certify that we have laid off, platted and subdivided, and do hereby lay off, plat and subdivide, said real estate in accordance with the within plat.

Owner/Developer:	
Pulte Homes of Indiana, LLC,	Joseph Marx
an Indiana Limited Liability Company	Vice President of Land Development
11590 North Meridian Street, Suite 530	Indiana Division .
Carmel, Indiana 46032	

I, do hereby certify that the real estate as described shall be known as Jacobi Legacy Farms.

State of Indiana	) ) SS
County of	) 33

Before me, the undersigned, a Notary Public in for said county and state, personally appeared Joseph Marx, Vice President of Land Development, Indiana Division, of Pulte Homes of Indiana, LLC, an Indiana Limited Liability Company, and acknowledged the execution of the forgoing

secondary plat, for and on bendin of Futte Homes of Indiana, LLC
This, 20
Witness my signature and seal this day of day of, 20

fitness	my	signature	and	seal	this	day	of .	 _ day	of		, ?	20	
									 Notar	y Public,			_
									 Printe	d Name			
ounty	of Re	esidence:											

my conn	mosion expires.	•	
<u>TOWN</u>	APPROVA	<u>L</u>	

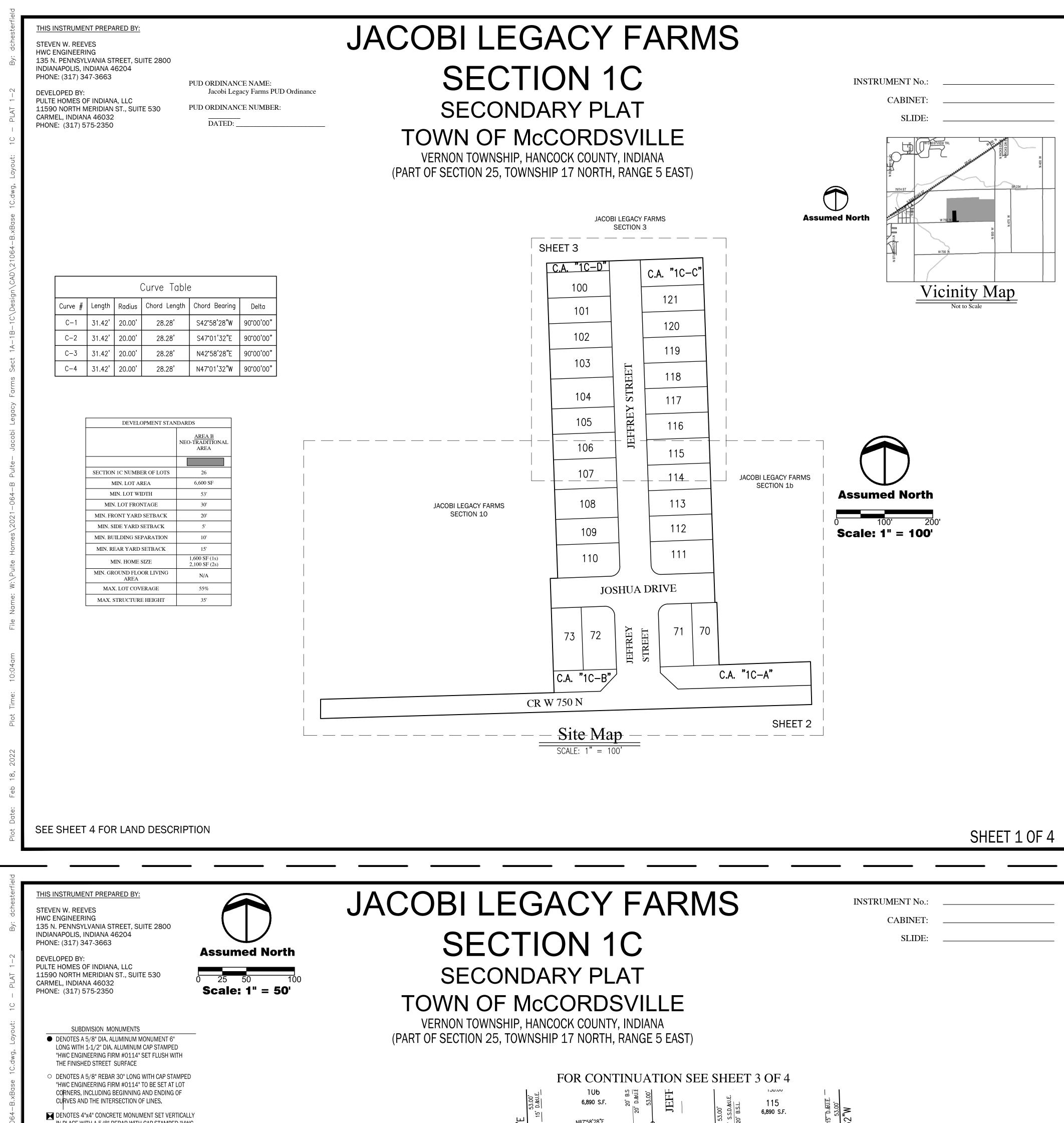
<u>McCORDSVILLE</u>	<u>ADVISORY PL</u>	<u>AN COMMISSION</u>	
This is to certify that	this plat has been	approved by the McCordsville	Advisory Plan Co

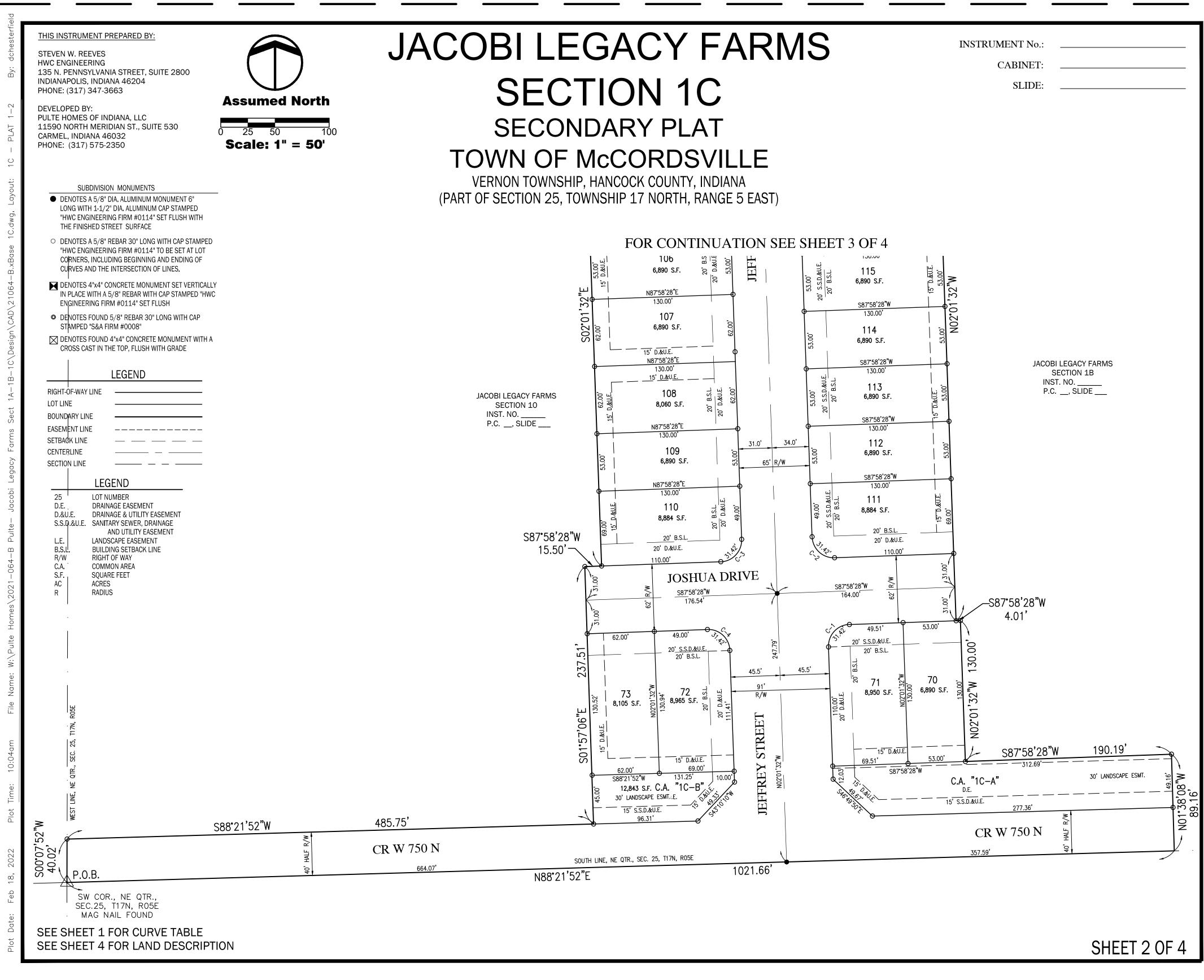
This is to certify that this plat has been a	pproved by the McCordsville Advisory Plan Commission
the, 20, v	under the authority provided by:
Signature	Signature

### PUD, COVENANTS & OTHER NOTES

The subject tract is zoned Jacobi Legacy Farms PUD ORDINANCE No. \_\_\_\_\_ an Ordinance amending the Town of McCordsville Zoning Ordinance.

Supplementary Declaration — This plat, together with all lots, streets, common areas, and real estate described herein is subject in all respects to the Declaration of Covenants Conditions and Restrictions of Jacobi Legacy Farms set forth on the Plat of Jacobi Legacy Farms recorded with the Recorder of Hancock County, Indiana in Slide \_\_\_\_\_, Cabinet \_\_\_\_, Instrument # . (the "Covenants"), and this constitutes a supplement declaration within the meaning of the covenants.





THIS INSTRUMENT PREPARED BY:

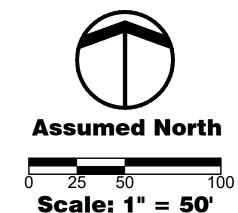
STEVEN W. REEVES HWC ENGINEERING 135 N. PENNSYLVANIA STREET, SUITE 2800 INDIANAPOLIS, INDIANA 46204 PHONE: (317) 347-3663

**DEVELOPED BY:** PULTE HOMES OF INDIANA, LLC 11590 NORTH MERIDIAN ST., SUITE 530 CARMEL, INDIANA 46032 PHONE: (317) 575-2350

SUBDIVISION MONUMENTS

THE FINISHED STREET SURFACE

● DENOTES A 5/8" DIA. ALUMINUM MONUMENT 6" LONG WITH 1-1/2" DIA. ALUMINUM CAP STAMPED "HWC ENGINEERING FIRM #0114" SET FLUSH WITH



### JACOBI LEGACY FARMS SECTION 1C SECONDARY PLAT

TOWN OF McCORDSVILLE

VERNON TOWNSHIP, HANCOCK COUNTY, INDIANA (PART OF SECTION 25, TOWNSHIP 17 NORTH, RANGE 5 EAST)

#### SECTION 3 INST. NO. P.C. \_\_, SLIDE \_\_\_ 325.00 S87°58'28"W C.A. "1C-C" N87°58'28"E S.S.&D.E. 9.880 S.F. S87°58'28"W 6,890 S.F. N87°58'28"E 121 130.00 6,890 S.F. 101 S87°58'28"W 6,890 S.F. 120 N87°58'28"E 6,890 S.F. 102 S87°58'28"W 6,890 S.F. 20, 130.00 34.0' 31.0' 119 N87°58'28"E 6,890 S.F. 65'|R/W S87°58'28"W 8,060 S.F. 130.00 118 15' D.&U.E 6,890 S.F. N87°58'28"E S87\*58'28"W 8,060 S.F. 117 6,890 S.F. N87°58'28"E S87\*58'28"W 130.00 105 6,890 S.F. 116 **JEFFREY** S87°58'28"W 130.00 6.890 S.F. 6,890 S.F. N87\*58'28"E 130.00 53.00' NO2'01' S87°58'28"W 130.00 6,890 S.F.

FOR CONTINUATION SEE SHEET 2 OF 4

114 6.890 S.F.

JACOBI LEGACY FARMS

**INSTRUMENT No.:** CABINET:

■ DENOTES 4"x4" CONCRETE MONUMENT SET VERTICALLY IN PLACE WITH A 5/8" REBAR WITH CAP STAMPED "HWC ENGINEERING FIRM #0114" SET FLUSH DENOTES FOUND 5/8" REBAR 30" LONG WITH CAP

O DENOTES A 5/8" REBAR 30" LONG WITH CAP STAMPED "HWC ENGINEERING FIRM #0114" TO BE SET AT LOT

CORNERS, INCLUDING BEGINNING AND ENDING OF

CURVES AND THE INTERSECTION OF LINES.

STAMPED "S&A FIRM #0008" DENOTES FOUND 4"x4" CONCRETE MONUMENT WITH A

CROSS CAST IN THE TOP, FLUSH WITH GRADE

**LEGEND** RIGHT-OF-WAY LINE LOT LINE **BOUNDARY LINE** EASEMENT LINE SETBACK LINE CENTERLINE SECTION LINE

**LEGEND** LOT NUMBER 25 D.E. DRAINAGE EASEMENT DRAINAGE & UTILITY EASEMENT S.S.D.&U.E. SANITARY SEWER, DRAINAGE AND UTILITY EASEMENT L.E. LANDSCAPE EASEMENT B.S.L. BUILDING SETBACK LINE R/W RIGHT OF WAY C.A. COMMON AREA S.F. SQUARE FEET AC ACRES RADIUS

JACOBI LEGACY FARMS SECTION 10 INST. NO. \_ P.C. \_\_, SLIDE \_\_

SHEET 3 OF 4

THIS INSTRUMENT PREPARED BY:

STEVEN W. REEVES **HWC ENGINEERING** 135 N. PENNSYLVANIA STREET, SUITE 2800 INDIANAPOLIS, INDIANA 46204 PHONE: (317) 347-3663

SEE SHEET 1 FOR CURVE TABLE

SEE SHEET 4 FOR LAND DESCRIPTION

**DEVELOPED BY:** PULTE HOMES OF INDIANA, LLC 11590 NORTH MERIDIAN ST., SUITE 530 CARMEL, INDIANA 46032 PHONE: (317) 575-2350

JACOBI LEGACY FARMS

# SECTION 1C

SECONDARY PLAT

TOWN OF McCORDSVILLE VERNON TOWNSHIP, HANCOCK COUNTY, INDIANA

(PART OF SECTION 25, TOWNSHIP 17 NORTH, RANGE 5 EAST)

LAND DESCRIPTION

A part of the Northeast Quarter of Section 25, Township 17 North, Range 5 East of the Second Principal Meridian, Vernon Township, Hancock County, Indiana, based upon a survey by HWC Engineering, Job Number 2021-064-A, certified by Adam J. Beery, PLS #20700069, more particularly described as follows:

BEGINNING at the southwest corner of said Northeast Quarter, marked by a mag nail; thence North 88 degrees 21 minutes 52 seconds East (bearings based upon Indiana State Plane East Zone Coordinate System) along the south line of said Northeast Quarter a distance of 1021.66 feet; thence North 01 degrees 38 minutes 08 seconds West a distance of 89.16 feet; thence South 87 degrees 58 minutes 28 seconds West a distance of 190.19 feet; thence North 02 degrees 01 minutes 32 seconds West a distance of 130.00 feet; thence South 87 degrees 58 minutes 28 seconds West a distance of 4.01 feet; thence North 02 degrees 01 minutes 32 seconds West a distance of 717.00 feet; thence South 87 degrees 58 minutes 28 seconds West a distance of 325.00 feet; thence South 02 degrees 01 minutes 32 seconds East a distance of 655.00 feet; thence South 87 degrees 58 minutes 28 seconds West a distance of 15.50 feet; thence South 01 degrees 57 minutes 06 seconds East a distance of 237.51 feet to a point 40 feet north by perpendicular measure from said south line of said Northeast Quarter; thence South 88 degrees 21 minutes 52 seconds West parallel with said south line a distance of 485.75 feet to the west line of said Northeast Quarter; thence South 00 degrees 07 minutes 52 seconds West along said west line a distance of 40.02 feet to the POINT OF BEGINNING, containing 7.919 acres, more or less.

This subdivision consists of 26 lots numbered 70 through 73 and 100 through 121 (all inclusive), together with (4) four Common Areas labeled C.A."1C-A", C.A."1C-B", C.A."1C-C" and C.A."1C-D", together with streets and easements as shown hereon. The size of the lots and width of streets are shown in feet and decimal parts thereof.

Cross-Reference is hereby made to a survey plat prepared by HWC Engineering. in accordance with Title 865, Article 1, Chapter 12 of the Indiana Administrative Code, recorded as Instrument Number \_ in the Office of the Recorder of Hancock County, Indiana.

I further certify that I am a Registered Land Surveyor, licensed in compliance with the laws of the State of Indiana and that the within plat represents a subdivision of the lands surveyed within the cross referenced survey plat, and that to the best of my knowledge and belief there has been no change from the matters of survey revealed by the cross referenced survey on any lines that are common with the new subdivision.

Witness by signature this \_\_\_\_ day of \_\_\_\_, 20 \_\_\_.

STEVEN W. REEVES Professional Surveyor #20400005

E-Mail: sreeves@hwcenaineerina.com

I affirm, under the penalties for perjury, that I have taken reasonable care to redact each social security number in this document, unless required by law, STEVEN W. REEVES

ACCEPTANCE OF DEED OF DEDICATION

We, the undersigned PULTE HOMES OF INDIANA, LLC., owners of the real estate shown and described on the plat herein and recorded in the Office of the Recorder of Hancock County, Indiana, do hereby lay off, plat and subdivide, said real estate in accordance with the within plat. We further certify that this plat is made and submitted with our free consent and desires.

This subdivision shall be known and designated as Jacobi Legacy Farms, Section 1C. All streets shown and not heretofore dedicated are hereby dedicated to the public.

Dedicated right—of—way in this subdivision consists of 2.80 acres and 2,296 lineal feet as measured along the centerline

of the road. The HOA shall be solely responsible for all snow plowing of the internal subdivision streets.

The HOA shall be solely responsible for all landscaping and landscape maintenance within the median. The town of Front Yard Building Setback Lines are hereby established as shown on this plat, between which lines and the property

lines of the street, there shall be erected or maintained no building or structure. A perpetual utility easement is hereby granted to any private or public utility or municipal department, their successors and assigns, within the area shown on the plat and marked "Utility Easement", to install, lay, construct, renew, operate, maintain and remove conduits, cables, pipes, poles and wires, overhead and underground, with all necessary braces, guys, anchors and other equipment for the purpose of serving the subdivision and other property with telephone, internet, cable tv, electric and gas, sewer and water service as a part of the respective utility systems; also is granted (subject to the prior rights of the public therein or other governing codes and ordinances) the right to use the streets and lots with aerial service wires to serve adjacent lots and street lights, the right to cut down and remove or trim and keep trimmed any trees or shrubs that interfere or threaten to interfere with any of the said private or public utility equipment, and the right is hereby granted to enter upon the lots at all times for all of the purposes aforesaid. No permanent structures, fences, or trees shall be placed on said area as shown on the plat and marked "Utility Easement", but same may be used for gardens, shrubs, landscaping and other purposes that do not then or later interfere with the aforesaid

In addition, this Deed shall dedicate to the Town of McCordsville, Indiana, any and all sewer infrastructure installed for, by or on behalf of the undersigned, said infrastructure to include but not be limited to the sewer collection system, force main, lift station, or any other component part of the sewer system which serves the subject subdivision.

The right to enforce these provisions by injunction, together with the right to cause the removal, by due process of law, of any structure or part thereof erected, or maintained in violation hereof, is hereby maintained in violation hereof, is hereby dedicated to the Town of McCordsville, Indiana, its assigns or designated agent or representative.

Be it resolved by the McCordsville Town Council, McCordsville, Indiana, that the dedications shown on this plat are hereby approved and accepted this \_\_\_ day of \_\_\_\_\_, 20\_\_\_.

Barry Wood, President

user or the rights herein granted.

DRAINAGE COVENANT

Channels, tile drains 8—inch or larger, inlets and outlets of detention and retention ponds, and appurtenances thereto within designated drain easements are extensions of the McCordsville's stormwater drainage system and are the responsibility of the McCordsville Drainage Board and/or the McCordsville Public Works Commissioner. Drainage swales and tile drains less than 8-inch in inside diameter shall be the responsibility of the property owner or homeowner association.

A petition addressed to the McCordsville Drainage Board has been filed in duplicate with the McCordsville Town Engineer, requesting that the subdivision's storm drainage system and its casements be accepted into the regulated drain system. Channels, tile drains 8—inch or larger, inlets and outlets of detention and retention ponds, and appurtenances thereto within designated drain easements are extensions of the McCordsville's stormwater drainage system and are the responsibility of the McCordsville Drainage Board and/or the McCordsville Public Works Commissioner. Drainage swales and tile drains less than 8—inch in inside diameter shall be the responsibility of the property owner or homeowner association. The storm drainage system and its easements that are accepted in to the regulated drainage system are delineated on the plat as Regulated Drainage Easements (RDE's). Regulated Drainage Easements are stormwater easements and drainage rights of way that are hereby dedicated to the public and to McCordsville, Indiana, for the sole and exclusive purpose of controlling surface water and/or for installation, operation, and maintenance of storm sewers and tile drains as defined in McCordsville Stormwater Management Ordinance. These drainage easements are established under authority of the Indiana Drainage Code and the said Board may exercise powers and duties as provided in said code. All other storm drainage easements have not been accepted into the town's system. All drainage improvements performed relative to the conveyance of Stormwater runoff and the perpetual maintenance thereof, with the latter easements, shall be the responsibility of the owner or homeowner association. The McCordsville Drainage Board assumes no responsibility relative to said improvements or the maintenance thereof. This subdivision contains 0 linear feet of open ditches and 0 feet of subsurface drains that will be included in the Town's Regulated Drainage System.

JACOBI LEGACY FARMS

SECTION 1B

P.C. \_\_, SLIDE \_\_\_

INST. NO.

CERTIFICATE OF OWNERSHIP We the undersigned, Pulte Homes of Indiana, LLC being the owners of the real estate shown and described herein, do hereby certify that we have laid off, platted and subdivided, and do hereby lay off, plat and subdivide, said real estate in accordance with the within plat.

INSTRUMENT No.

**CABINET:** 

Owner/Developer:	
Pulte Homes of Indiana, LLC,	Joseph Marx
an Indiana Limited Liability Company	Vice President of Land Development
11590 North Meridian Street, Suite 530	Indiana Division '
Carmel, Indiana 46032	

I, do hereby certify that the real estate as described shall be known as Jacobi Legacy Farms,

State of Indiana	) ) SS
County of	) 33 )

My commission expires: \_\_\_

TOWN APPROVAL

Before me, the undersigned, a Notary Public in for said county and state, personally appeared Joseph Marx, Vice President of Land Development, Indiana Division, of Pulte Homes of Indiana, LLC, an Indiana Limited Liability Company, and acknowledged the execution of the forgoing secondary plat, for and on behalf of Pulte Homes of Indiana, LLC

becomedly plac, for and on bentan or runte he	inics of indiana, ELO
This,	20
Witness my signature and seal this day of $\_$	, day of, 20

litness my signature and seal this day of	, day of, 20
	Notary Public,
	Printed Name
ounty of Residence:	

10 111 7 11 11 10 17	<u> </u>		
<b>McCORDSVILLE</b>	ADVISORY PLAN	COMMISSION	

This is to certify that	this plat has been	approved by the McCordsville	Advisory Plan Commission
the day of	, 20	, under the authority provided	by:

Signature	Signature
Printed Name	Printed Name

### PUD COVENANTS & OTHER NOTES

amending the Town of McCordsville Zoning Ordinance.

UL	<i>,</i>	<u> </u>	1110	<u> </u>	11111	11016	<u>.                                    </u>				
т,						_	DLID	ADDINIANIOE	A.I.	0 1:	
ine :	Sud lect	tract is	zonea	Jacobi	Leaacv	/ Farms	PUD	ORDINANCE	NO.	an Ordinance	e

Supplementary Declaration — This plat, together with all lots, streets, common areas, and real estate described herein is subject in all respects to the Declaration of Covenants Conditions and Restrictions of Jacobi Legacy Farms set forth on the Plat of Jacobi Legacy Farms recorded with the Recorder of Hancock County, Indiana in Slide \_\_\_\_\_, Cabinet \_\_\_\_, Instrument # . (the "Covenants"), and this constitutes a supplement declaration within the meaning of the covenants.

SHEET 4 OF 4