

10' T.C.A. 70.00'

70.00' N89°50'16"W 790.00'

2 OF 4

10' T.C.A. 70.00'

K:\IND_LDEV\00000000_Villages_at_Brookside_Sec_14

75.00'

75.00'

THIS INSTRUMENT PREPARED BY: TERRY D WRIGHT PROFESSIONAL LAND SURVE

TERRY D. WRIGHT PROFESSIONAL LAND SURVEYOR INDIANA #9700013
HAMILTON DESIGNS, LLC.
11 MUNICIPAL DRIVE, SUITE 300

INSTRUMENT PREPARED FOR:

FISHERS, IN 46038

GRAND COMMUNITIES, LLC FISCHER DEVELOPMENT COMPANY 6602 E. 75TH STREET, STE. 400 INDIANAPOLIS, IN 46250 CONTACT: GARY CARPENTER PHONE: (317) 457-4816 EMAIL: gcarpenter@fischerhomes.com

SECONDARY PLAT OF VILLAGES AT BROOKSIDE SECTION 14

PART OF THE SOUTHWEST QUARTER OF SECTION 23-T17N-R5E IN HANCOCK COUNTY, INDIANA

villages 'at brookside GRAPHIC SCALE IN FEET ıN⊉4ŀ°41'07"E 45.94 N00°17'35"E 5.04 S89°42'25"E 52.00 S89°50'16"E 89.71 S89°50'16"E 158.30' 75.00 N017'35"E 10' D.&U.E. 10' D.&U.E. 52' R/W C.A. #14-2 15,026 sq.ft. VAR. D.&U.E.&L.M.A.E. 362 12,748 sq.ft. 393 9,675 sq.ft. 10,793 sq.ft. 20' D.&U.E. 20' D.&U.E. VILLAGE S89°50'16"E 407.26' N89°50'16 W 53.83' 61.22 70.00' N89°50'16"W 20' D.U.&S.S.E. 53.83 $\Delta = 3^{\circ}52'32'$ R = 176.00'11,332 sq.ft. 10,267 sq.ft. 10,633 sq.ft. _=11.91', 9,730 sq.ft. 10,425 sq.ft. T = 5.95525' D.&U.E. S00°09'44"W 10' T.C.A. 75.00' 70.00 70.00' 139.40

VILLAGES AT BROOKSIDE SECTION 14

PART OF THE SOUTHWEST QUARTER OF SECTION 23, TOWNSHIP 17 NORTH AND RANGE 5 EAST IN HANCOCK COUNTY, INDIANA, MORE PARTICULARLY DESCRIBED AS FOLLOWS:

BEGINNING AT THE SOUTHEAST CORNER OF VILLAGES AT BROOKSIDE, SECTION 13B, RECORDED AS INSTRUMENT NUMBER 202011088, IN PLAT CABINET D, SLIDE 108, IN THE OFFICE OF THE RECORDER FOR HANCOCK COUNTY, INDIANA; THE FOLLOWING SEVEN (7) COURSES ARE ON AND ALONG THE EAST BOUNDARY LINE OF SAID VILLAGES AT BROOKSIDE, SECTION 13B, 1) NORTH 00 DEGREES 09 MINUTES 44 SECONDS EAST 191.00 FEET; 2) NORTH 89 DEGREES 50 MINUTES 16 SECONDS WEST 8.76 FEET; 3) NORTH 00 DEGREES 09 MINUTES 44 SECONDS EAST 129.00 FEET; 4) SOUTH 89 DEGREES 50 MINUTES 16 SECONDS EAST 36.50 FEET; 5) NORTH 00 DEGREES 09 MINUTES 44 SECONDS EAST 220.00 FEET; 6) NORTH 18 DEGREES 43 MINUTES 19 SECONDS EAST 53.69 FEET; 7) NORTH 50 DEGREES 45 MINUTES 21 SECONDS EAST 127.16 FEET TO THE SOUTHEAST CORNER OF VILLAGES AT BROOKSIDE, SECTION 13A, RECORDED AS INSTRUMENT NUMBER 201811423, IN PLAT CABINET D, SLIDE 39 & 40, PAGES 1-5, IN SAID RECORDER'S OFFICE, THENCE CONTINUE NORTH 50 DEGREES 45 MINUTES 21 SECONDS EAST ALONG THE SOUTHERN BOUNDARY LINE OF SAID VILLAGES AT BROOKSIDE, SECTION 13A, 47.99 FEET TO THE NORTHWEST CORNER OF VILLAGES AT BROOKSIDE, SECTION 12, RECORDED AS INSTRUMENT NUMBER 201613560, IN PLAT CABINET C, SLIDE 386, IN THE AFORESAID RECORDER'S OFFICE; THE FOLLOWING SIX (6) COURSES BEING ON AND ALONG THE BOUNDARY OF SAID VILLAGES AT BROOKSIDE, SECTION 12; 1) SOUTH 67 DEGREES 39 MINUTES 12 SECONDS EAST 99.13 FEET; 2) SOUTH 63 DEGREES 42 MINUTES 48 SECONDS EAST 57.67 FEET; 3) SOUTH 55 DEGREES 55 MINUTES 53 SECONDS EAST 101.22 FEET; 4) SOUTH 00 DEGREES 09 MINUTES 44 SECONDS WEST 262.80 FEET; 5) SOUTH 89 DEGREES 50 MINUTES 16 SECONDS EAST 158.30 FEET; 6) NORTH 24 DEGREES 41 MINUTES 07 SECONDS EAST 45.94 FEET TO THE SOUTHWEST CORNER OF VILLAGES AT BROOKSIDE, SECTION 3B, RECORDED AS INSTRUMENT NUMBER 130009793, IN PLAT CABINET C, SLIDE 324, IN THE AFORESAID RECORDER'S OFFICE; THE FOLLOWING FOUR (4) COURSES ARE ON AND ALONG THE BOUNDARY OF SAID VILLAGES AT BROOKSIDE, SECTION 3B; 1) SOUTH 69 DEGREES 54 MINUTES 46 SECONDS EAST 137.10 FEET; 2) SOUTH 89 DEGREES 42 MINUTES 25 SECONDS EAST 52.00 FEET; 3) NORTH 00 DEGREES 17 MINUTES 35 SECONDS EAST 5.04 FEET; 4) SOUTH 89 DEGREES 50 MINUTES 16 SECONDS EAST 89.71 FEET: THENCE SOUTH 00 DEGREES 09 MINUTES 44 SECONDS WEST 181.00 FEET; THENCE NORTH 89 DEGREES 50 MINUTES 16 SECONDS WEST 53.83 FEET TO A TANGENT CURVE, SAID CURVE HAVING A RADIUS OF 176.00 FEET, THE RADIUS POINT OF WHICH BEARS NORTH 00 DEGREES 09 MINUTES 44 SECONDS EAST: THENCE WESTERLY ALONG SAID CURVE AN ARC DISTANCE OF 11.91 FEET TO THE POINT OF TANGENCY OF SAID CURVE, SAID POINT BEING SOUTH 04 DEGREES 02 MINUTES 16 SECONDS WES 176.00 FEET FROM THE RADIUS POINT OF SAID CURVE; THENCE SOUTH 00 DEGREES 09 MINUTES 44 SECONDS WEST 139.40 FEET: THENCE NORTH 89 DEGREES 50 MINUTES 16 SECONDS WEST 790.00 FEET TO THE PLACE OF BEGINNING, CONTAINING 8.99 ACRES. MORE OR LESS, SUBJECT TO ALL LEGAL HIGHWAYS, RIGHTS-OF-WAYS, EASEMENTS, AND RESTRICTIONS OF RECORD.

THIS SUBDIVISION CONSISTS OF 26 LOTS AND 2 COMMON AREAS LABELED AS "C.A.#14-1 & #14-2", AND SHALL BE KNOWN AND DESIGNATED AS VILLAGES AT BROOKSIDE SECTION 14. ALL RIGHTS-OF-WAY SHOWN AND NOT HERETOFORE DEDICATED ARE HEREBY DEDICATED TO THE PUBLIC.

THE SIZE OF THE LOTS AND WIDTHS OF STREETS AND EASEMENTS ARE SHOWN IN FIGURES DENOTING FEET AND

CROSS-REFERENCE IS HEREBY MADE TO SURVEY PLAT RECORDED PREPARED BY STOEPPELWERTH & ASSOCIATES, DATED ______, _____, INSTRUMENT NO.

THE RECORDER OF HANCOCK COUNTY, INDIANA.

3 OF 4

THIS INSTRUMENT PREPARED BY:

K:\IND_LDEV\00000000_Villages_at_Brookside_Sec_14

TERRY D. WRIGHT PROFESSIONAL LAND SURVEYOR INDIANA #9700013
HAMILTON DESIGNS, LLC.
11 MUNICIPAL DRIVE, SUITE 300

FISHERS, IN 46038 INSTRUMENT PREPARED FOR:

GRAND COMMUNITIES, LLC
FISCHER DEVELOPMENT COMPANY
6602 E. 75TH STREET, STE. 400
INDIANAPOLIS, IN 46250
CONTACT: GARY CARPENTER
PHONE: (317) 457-4816
EMAIL: gcarpenter@fischerhomes.com

TOWN APPROVAL

McCORDSVILLE ADVISORY PLAN COMMISSION:

This is to certify that this plat has been approved by the McCordsville Advisory Plan Commission the _____ day of _______, 2021, under the authority provided by:

Signature	Signatur	~e
Printed Name	Printed	Name

DRAINAGE COVENANT

Channels, tile drains 8—inch or larger, inlets and outlets of detention and retention ponds, and appurtenances thereto within designated drain easements are extensions of the McCordsville's stormwater drainage system and are the responsibility of the McCordsville Drainage Board and/or the McCordsville Public Works Commissioner. Drainage swales and tile drains less than 8—inch in inside diameter shall be the responsibility of the property owner or homeowner association.

A petition addressed to the McCordsville Drainage Board has been filed in duplicate with the McCordsville Town Engineer, requesting that the subdivision's storm drainage system and its easements be accepted into the regulated drain system. Channels, tile drains 8—inch or larger, inlets and outlets of detention and retention ponds, and appurtenances thereto within designated drain easements are extensions of the McCordsville's stormwater drainage system and are the responsibility of the McCordsville Drainage Board and/or the McCordsville Public Works Commissioner. Drainage swales and tile drains less than 8-inch in inside diameter shall be the responsibility of the property owner or homeowner association. The storm drainage system and its easements that are accepted in to the regulated drainage system are delineated on the plat as Regulated Drainage Easements (RDE's). Regulated Drainage Easements are stormwater easements and drainage rights of way that are hereby dedicated to the public and to McCordsville, Indiana, for the sole and exclusive purpose of controlling surface water and/or for installation, operation, and maintenance of storm sewers and tile drains as defined in McCordsville Stormwater Management Ordinance. These drainage easements are established under authority of the Indiana Drainage Code and the said Board may exercise powers and duties as provided in said code. All other storm drainage easements have not been accepted into the town's system. All drainage improvements performed relative to the conveyance of Stormwater runoff and the perpetual maintenance thereof, with the latter easements, shall be the responsibility of the owner or homeowner association. The McCordsville Drainage Board assumes no responsibility relative to said improvements or the maintenance thereof. This subdivision contains 790 linear feet of open ditches and 1,628 feet of subsurface drains that will be included in the Town's Regulated Drainage System.

Supplementary Declaration — This plat, together with all lots, streets, common areas, and real estate described herein is subject in all respects to the Declaration of Covenants Conditions and Restrictions and Reservation of Easements for the Villages at Brookside set forth on the Plat of Villages at Brookside Recorded with the Recorder of Hancock County, Indiana Instrument # and all amendments and supplements thereto. (the "Covenants"), and this constitutes a supplement declaration within the meaning of the Covenants.

STORM IN	VENTORY CHART
12" R.C.P.	503 L.F.
15" R.C.P.	150 L.F.
18" R.C.P.	470 L.F.
21" R.C.P.	O L.F.
30" R.C.P.	O L.F.
TOTAL	1,123 L.F.

SECONDARY PLAT OF VILLAGES AT BROOKSIDE SECTION 14

PART OF THE SOUTHWEST QUARTER OF SECTION 23-T17N-R5E IN HANCOCK COUNTY, INDIANA

ACCEPTANCE OF DEED OF DEDICATION

We, the undersigned Grand Communities, LLC. owners of the real estate shown and described on the plat heretofore recorded in the Hancock County Recorder's Office on the _____, and recorded in the

Hancock County Recorder's Office as Instrument #_______, Slid ______, and Cabinet ______, do hereby certify that we have laid off, platted and subdivided, said real estate in accordance with the within plat. We do further certify that this plat is made and submitted with our free consent and

This subdivision shall be known and designated as Villages At Brookside, Section 14, an addition to Villages At Brookside. All streets shown and not heretofore dedicated are hereby dedicated to the public.

Front yard building setback lines are hereby established as shown on this plat, between which lines and the property lines of the street, there shall be erected or maintained no building or structure.

Right of way shown on this plat and heretofore dedicated to the Town consists of 1.74 acres.

A perpetual utility easement is hereby granted to any private or public utility or municipal department, their successors and assigns, within the area shown on the plat and marked "Utility Easement", to install, lay, construct, renew, operate, maintain and remove conduits, cables, pipes, poles and wires, overhead and underground, with all necessary braces, guys, anchors and other equipment for the purpose of serving the subdivision and other property with telephone, internet, cable tv, electric and gas, sewer and water service as a part of the respective utility systems; also is granted (subject to the prior rights of the public therein or other governing codes and ordinances) the right to use the streets and lots with aerial service wires to serve adjacent lots and street lights, the right to cut down and remove or trim and keep trimmed any trees or shrubs that interfere or threaten to interfere with any of the said private or public utility equipment, and the right is hereby granted to enter upon the lots at all times for all of the purposes aforesaid. No permanent structures, fences, or trees shall be placed on said area as shown on the plat and marked "Utility Easement," but same may be used for gardens, shrubs, landscaping and other purposes that do not then or later interfere with the aforesaid user or the rights herein granted.

In addition, this Deed shall dedicate to the Town of McCordsville, Indiana, any and all sewer infrastructure installed for, by or on behalf of the undersigned, said infrastructure to include but not be limited to the sewer collection system, force main, lift station, or any other component part of the sewer system which serves the subject subdivision.

The right to enforce these provisions by injunction, together with the right to cause the removal, by due process of law, of any structure or part thereof erected, or maintained in violation hereof, is hereby maintained in violation hereof, is hereby dedicated to the Town of McCordsville, Indiana, its assigns or designated agent or representative.

Be it resolved by the McCordsville Town Council, McCordsville, Indiana, that the dedications shown on this plat are hereby approved and accepted this ______ day of ______, 2021.

President

CERTIFICATE OF OWNERSHIP

We, Grand Communities, LLC., does hereby certify that it is the owner of the property described in the above caption and that as such owner it has caused the said above described property to be surveyed and subdivided as shown on the herein drawn plat, as its free and voluntary act and deed.

Grand Communities, LLC. A Kentucky Limited Partnership By Fischer Development Company its General Partner

By:______ Todd E. Huss, President

This is an acknowledgement clause; no oath or affirmation was administered to the signer. The Foregoing instrument was acknowledged before me this ______ day of _______, 2021 by Todd E. Huss, President of Grand Communities, LLC, a Kentucky limited liability company, on behalf of the

Notary Public	
My Commission Expires	

REGISTERED LAND SURVEYOR'S CERTIFICATE

I, THE UNDERSIGNED, HEREBY CERTIFY THAT I AM A REGISTERED LAND SURVEYOR, LICENSED IN COMPLIANCE WITH THE LAWS OF THE STATE OF INDIANA AND THAT THE WITHIN PLAT REPRESENTS A SUBDIVISION OF THE LANDS SURVEYED WITHIN THE CROSS—REFERENCED SURVEY PLAT, AND AS EXCEPT AS NOTED, THERE HAS BEEN NO CHANGE FROM THE MATTERS OF SURVEY REVEALED BY THE CROSS—REFERENCED SURVEY ON ANY LINES THAT ARE COMMON WITH THE NEW SUBDIVISION. I FURTHER CERTIFY THAT THE SAID SUBDIVISION WAS PLATTED UNDER MY DIRECT SUPERVISION AND CONTROL AND IS TRUE AND CORRECT TO THE BEST OF MY KNOWLEDGE AND BELIEF.

REDACTION STATEMENT:

"I AFFIRM, UNDER THE PENALTIES FOR PERJURY, THAT I HAVE TAKEN REASONABLE CARE TO REDACT

EACH SOCIAL SECURITY NUMBER IN THIS DOCUMENT, UNLESS REQUIRED BY LAW."

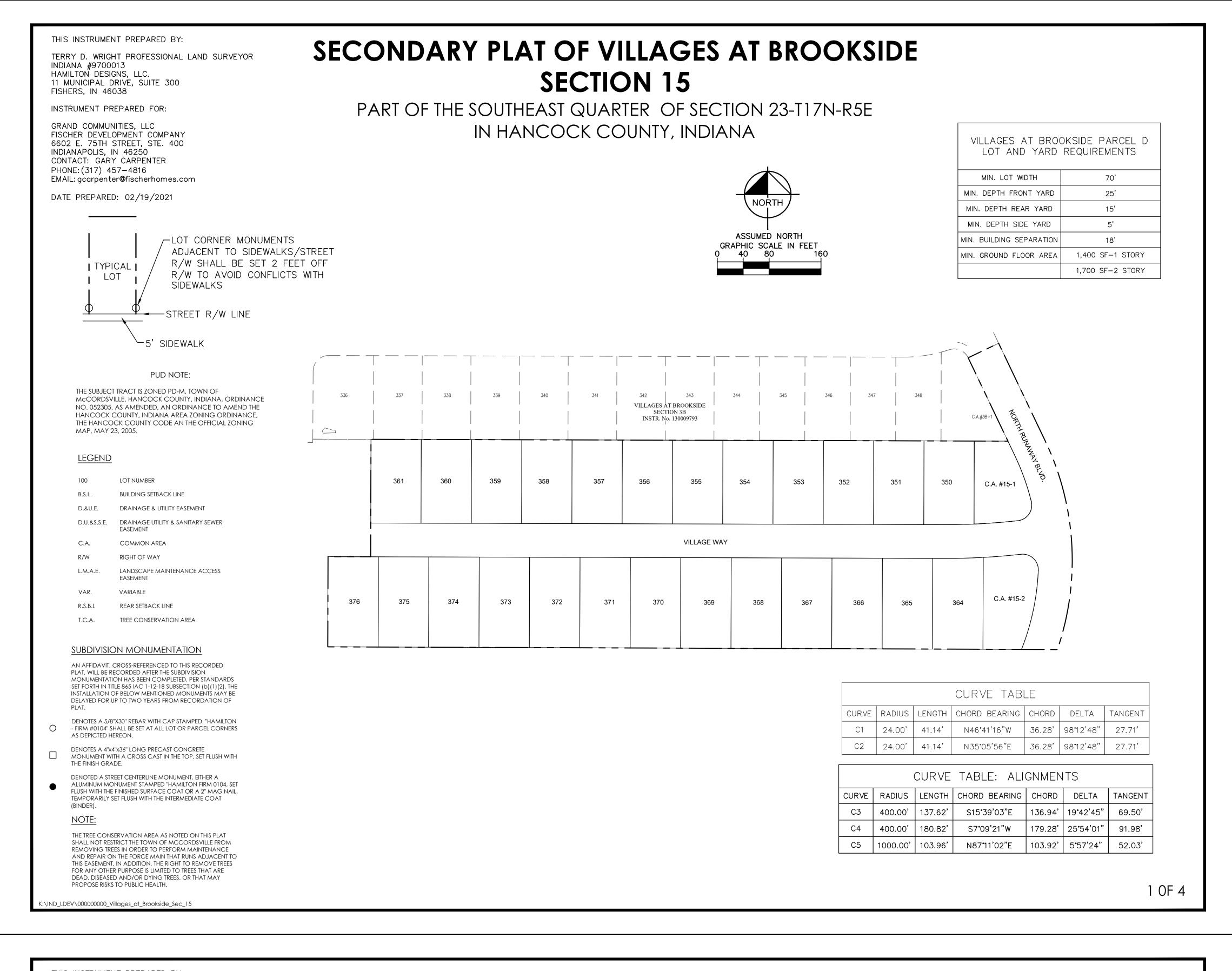
TERRY D. WRIGHT, PS INDIANA REGISTRATION NO 9700013	
STATE OF)) SS:
COUNTY)	
BEFORE ME THE UNDERSIGNED NOTARY PUBLIC, IN AND FOR THE PERSONALLY APPEARED TERRY WRIGHT AND ACKNOWLEDGED THE FORGOING INSTRUMENT AS THEIR VOLUNTARY ACT AND DEED.	· · · · · · · · · · · · · · · · · · ·
WITNESS MY HAND AND NOTARY SEAL THIS DAY OF, 2021.	
SIGNATURE:NAME:	PRINTED

MY COMMISSION EXPIRES:_____

RESIDENCE:_____

4 OF 4

COUNTY OF



THIS INSTRUMENT PREPARED BY:
TERRY D. WRIGHT PROFESSIONAL

TERRY D. WRIGHT PROFESSIONAL LAND SURVEYOR INDIANA #9700013 HAMILTON DESIGNS, LLC.
11 MUNICIPAL DRIVE, SUITE 300

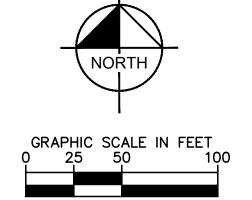
INSTRUMENT PREPARED FOR:

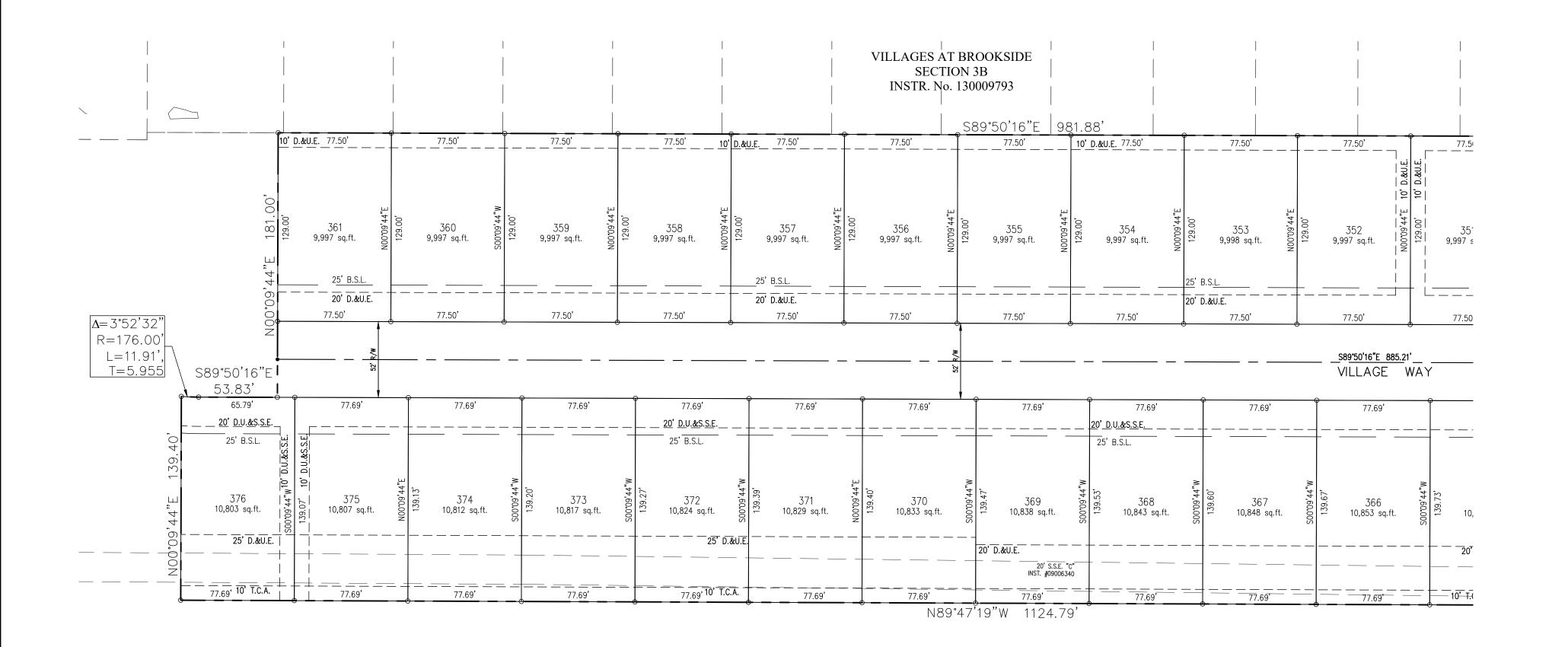
FISHERS, IN 46038

GRAND COMMUNITIES, LLC FISCHER DEVELOPMENT COMPANY 6602 E. 75TH STREET, STE. 400 INDIANAPOLIS, IN 46250 CONTACT: GARY CARPENTER PHONE: (317) 457-4816 EMAIL: gcarpenter@fischerhomes.com

SECONDARY PLAT OF VILLAGES AT BROOKSIDE SECTION 15

PART OF THE SOUTHEAST QUARTER OF SECTION 23-T17N-R5E IN HANCOCK COUNTY, INDIANA





THIS INSTRUMENT PREPARED BY:

TERRY D. WRIGHT PROFESSIONAL LAND SURVEYOR INDIANA #9700013
HAMILTON DESIGNS, LLC.
11 MUNICIPAL DRIVE, SUITE 300

INSTRUMENT PREPARED FOR:

FISHERS, IN 46038

GRAND COMMUNITIES, LLC
FISCHER DEVELOPMENT COMPANY
6602 E. 75TH STREET, STE. 400
INDIANAPOLIS, IN 46250
CONTACT: GARY CARPENTER
PHONE: (317) 457-4816
EMAIL: gcarpenter@fischerhomes.com

SECONDARY PLAT OF VILLAGES AT BROOKSIDE SECTION 15

PART OF THE SOUTHEAST QUARTER OF SECTION 23-T17N-R5E IN HANCOCK COUNTY, INDIANA

VILLAGES AT BROOKSIDE SECTION 15

PART OF THE SOUTHWEST QUARTER OF SECTION 23, TOWNSHIP 17 NORTH AND RANGE 5 EAST IN HANCOCK COUNTY, INDIANA, MORE PARTICULARLY DESCRIBED AS FOLLOWS:

BEGINNING AT THE SOUTHEAST CORNER OF VILLAGES AT BROOKSIDE, SECTION 3B, RECORDED AS INSTRUMENT NUMBER 130009793, IN PLAT CABINET C, SLIDE 324, IN THE OFFICE OF THE RECORDER FOR HANCOCK COUNTY, INDIANA; THE FOLLOWING TWO (2) COURSES BEING ON AND ALONG THE BOUNDARY OF SAID VILLAGES AT BROOKSIDE, SECTION 3B; 1) NORTH 25 DEGREES 30 MINUTES 25 SECONDS WEST 142.32 FEET; 2) NORTH 64 DEGREES 29 MINUTES 35 SECONDS EAST 52.00 FEET; THENCE SOUTH 25 DEGREES 30 MINUTES 25 SECONDS EAST 167.17 FEET TO A TANGENT CURVE, THE RADIUS POINT BEING SOUTH 64 DEGREES 29 MINUTES 35 SECONDS WEST 426.00 FEET FROM SAID POINT; THENCE SOUTHERLY ALONG SAID CURVE AN ARC DISTANCE OF 329.88 FEET TO THE POINT OF TANGENCY OF SAID CURVE, SAID POINT BEING SOUTH 71 DEGREES 08 MINUTES 19 SECONDS EAST 426.00 FEET FROM THE RADIUS POINT OF SAID CURVE; THENCE NORTH 89 DEGREES 47 MINUTES 19 SECONDS WEST 1,124.79 FEET; THENCE NORTH 00 DEGREES 09 MINUTES 44 SECONDS EAST 139.40 FEET TO A TANGENT CURVE. THE RADIUS POINT OF SAID CURVE BEING NORTH 04 DEGREES 02 MINUTES 16 SECONDS EAST 176.00 FEET FROM SAID POINT; THENCE EASTERLY ALONG SAID CURVE AN ARC DISTANCE OF 11.91 FEET TO THE POINT OF TANGENCY OF SAID CURVE, SAID POINT BEING SOUTH 00 DEGREES 09 MINUTES 44 SECONDS WEST 176.00 FEET FROM THE RADIUS POINT OF SAID CURVE; THENCE SOUTH 89 DEGREES 50 MINUTES 16 SECONDS EAST 53.83 FEET; THENCE NORTH OO DEGREES 09 MINUTES 44 SECONDS EAST 181.00 FEET TO A POINT ON THE SOUTHERN BOUNDARY OF THE AFORESAID VILLAGES AT BROOKSIDE, SECTION 3B; THENCE SOUTH 89 DEGREES 50 MINUTES 16 SECONDS EAST ALONG THE SOUTHERN BOUNDARY OF SAID VILLAGES AT BROOKSIDE, SECTION 3B A DISTANCE OF 981.88 FEET TO THE PLACE OF BEGINNING, CONTAINING 8.27 ACRES, MORE OR LESS, SUBJECT TO ALL LEGAL HIGHWAYS, RIGHTS-OF-WAYS, EASEMENTS, AND RESTRICTIONS OF

THIS SUBDIVISION CONSISTS OF 25 LOTS AND 2 COMMON AREAS LABELED AS "C.A.#15-1 & #15-2", AND SHALL BE KNOWN AND DESIGNATED AS VILLAGES AT BROOKSIDE SECTION 15. ALL RIGHTS-OF-WAY SHOWN AND NOT HERETOFORE DEDICATED ARE HEREBY DEDICATED TO THE PUBLIC.

THE SIZE OF THE LOTS AND WIDTHS OF STREETS AND EASEMENTS ARE SHOWN IN FIGURES DENOTING FEET AND CROSS—REFERENCE IS HEREBY MADE TO SURVEY PLAT RECORDED PREPARED BY STOEPPELWERTH & ASSOCIATES, DATED _______,

AS INSTRUMENT NO. _______IN THE OFFICE

OF THE RECORDER OF HANCOCK COUNTY, INDIANA.

ASSUMED NORTH GRAPHIC SCALE IN FEET 347 348 25 50 S89°50'16"E 981.88 77.50 10' D.&U.E.77.50' 51.88 352 9,997 sq.ft. C.A. #15-1 9,997 sq.ft. 9,982 sq.ft. 9,417 sq.ft. VAR. D.&U.E.&L.M.A.E. <u>Δ</u>=44°22'06 20' D.&U.E. R = 426.00'_=329.88' N84*12'20"E 64.76' T=173.710S89°50'16"E 885.21' VILLAGE WAY C.A. #15-2 364 10,901 sq.ft. 10,853 sq.ft. 10,859 sq.ft. 11,057 sq.ft. VAR. D.&U.E.&L.M.A.E. 20' D.&U.E. - 10' T.C.A. _{77.69}' 77.69**'** N89°47'19"W 1124.79'

3 OF 4

THIS INSTRUMENT PREPARED BY:

K:\IND_LDEV\00000000_Villages_at_Brookside_Sec_15

TERRY D. WRIGHT PROFESSIONAL LAND SURVEYOR INDIANA #9700013
HAMILTON DESIGNS, LLC.
11 MUNICIPAL DRIVE, SUITE 300

INSTRUMENT PREPARED FOR:

FISHERS, IN 46038

GRAND COMMUNITIES, LLC
FISCHER DEVELOPMENT COMPANY
6602 E. 75TH STREET, STE. 400
INDIANAPOLIS, IN 46250
CONTACT: GARY CARPENTER
PHONE: (317) 457-4816
EMAIL: gcarpenter@fischerhomes.com

TOWN APPROVAL

McCORDSVILLE ADVISORY PLAN COMMISSION:

This is to certify that this plat has been approved by the McCordsville Advisory Plan Commission the _____ day of _______, 2021, under the authority provided by:

Printed Name

Signature	Signature

DRAINAGE COVENANT

Printed Name

Channels, tile drains 8—inch or larger, inlets and outlets of detention and retention ponds, and appurtenances thereto within designated drain easements are extensions of the McCordsville's stormwater drainage system and are the responsibility of the McCordsville Drainage Board and/or the McCordsville Public Works Commissioner. Drainage swales and tile drains less than 8—inch in inside diameter shall be the responsibility of the property owner or homeowner association.

A petition addressed to the McCordsville Drainage Board has been filed in duplicate with the McCordsville Town Engineer, requesting that the subdivision's storm drainage system and its easements be accepted into the regulated drain system. Channels, tile drains 8—inch or larger, inlets and outlets of detention and retention ponds, and appurtenances thereto within designated drain easements are extensions of the McCordsville's stormwater drainage system and are the responsibility of the McCordsville Drainage Board and/or the McCordsville Public Works Commissioner. Drainage swales and tile drains less than 8-inch in inside diameter shall be the responsibility of the property owner or homeowner association. The storm drainage system and its easements that are accepted in to the regulated drainage system are delineated on the plat as Regulated Drainage Easements (RDE's). Regulated Drainage Easements are stormwater easements and drainage rights of way that are hereby dedicated to the public and to McCordsville, Indiana, for the sole and exclusive purpose of controlling surface water and/or for installation, operation, and maintenance of storm sewers and tile drains as defined in McCordsville Stormwater Management Ordinance. These drainage easements are established under authority of the Indiana Drainage Code and the said Board may exercise powers and duties as provided in said code. All other storm drainage easements have not been accepted into the town's system. All drainage improvements performed relative to the conveyance of Stormwater runoff and the perpetual maintenance thereof, with the latter easements, shall be the responsibility of the owner or homeowner association. The McCordsville Drainage Board assumes no responsibility relative to said improvements or the maintenance thereof. This subdivision contains 1,010 linear feet of open ditches and 1,010 feet of subsurface drains that will be included in the Town's Regulated Drainage System.

Supplementary Declaration — This plat, together with all lots, streets, common areas, and real estate described herein is subject in all respects to the Declaration of Covenants Conditions and Restrictions and Reservation of Easements for the Villages at Brookside set forth on the Plat of Villages at Brookside Recorded with the Recorder of Hancock County, Indiana Instrument # and all amendments and supplements thereto. (the "Covenants"), and this constitutes a supplement declaration within the meaning of the Covenants.

STORM INVE	ENTORY CHART
12" R.C.P.	480 L.F.
15" R.C.P.	337 L.F.
18" R.C.P.	329 L.F.
24" R.C.P.	127 L.F.
30" R.C.P.	0 L.F.
ΤΟΤΔΙ	1 273 I F

SECONDARY PLAT OF VILLAGES AT BROOKSIDE SECTION 15

PART OF THE SOUTHEAST QUARTER OF SECTION 23-T17N-R5E IN HANCOCK COUNTY, INDIANA

ACCEPTANCE OF DEED OF DEDICATION

We, the undersigned Grand Communities, LLC. owners of the real estate shown and described on the plat heretofore recorded in the Hancock County Recorder's Office on the ______, and recorded in the Hancock County Recorder's Office as Instrument #______, Slide

_____, and Cabinet _____, do hereby certify that we have laid off, platted and subdivided, said real estate in accordance with the within plat. We do further certify that this plat is made and submitted with our free consent and desires.

This subdivision shall be known and designated as Villages At Brookside, Section 15, an addition to Villages At Brookside. All streets shown and not heretofore dedicated are hereby dedicated to the public.

Front yard building setback lines are hereby established as shown on this plat,

between which lines and the property lines of the street, there shall be erected or maintained no building or structure.

Right of way shown on this plat and heretofore dedicated to the Town consists of 1.81 acres.

A perpetual utility easement is hereby granted to any private or public utility or municipal department, their successors and assigns, within the area shown on the plat and marked "Utility Easement", to install, lay, construct, renew, operate, maintain and remove conduits, cables, pipes, poles and wires, overhead and underground, with all necessary braces, guys, anchors and other equipment for the purpose of serving the subdivision and other property with telephone, internet, cable tv, electric and gas, sewer and water service as a part of the respective utility systems; also is granted (subject to the prior rights of the public therein or other governing codes and ordinances) the right to use the streets and lots with aerial service wires to serve adjacent lots and street lights, the right to cut down and remove or trim and keep trimmed any trees or shrubs that interfere or threaten to interfere with any of the said private or public utility equipment, and the right is hereby granted to enter upon the lots at all times for all of the purposes aforesaid. No permanent structures, fences, or trees shall be placed on said area as shown on the plat and marked "Utility Easement," but same may be used for gardens, shrubs, landscaping and other purposes that do not then or later interfere with the aforesaid user or the rights herein granted.

In addition, this Deed shall dedicate to the Town of McCordsville, Indiana, any and all sewer infrastructure installed for, by or on behalf of the undersigned, said infrastructure to include but not be limited to the sewer collection system, force main, lift station, or any other component part of the sewer system which serves the subject subdivision.

The right to enforce these provisions by injunction, together with the right to cause the removal, by due process of law, of any structure or part thereof erected, or maintained in violation hereof, is hereby maintained in violation hereof, is hereby dedicated to the Town of McCordsville, Indiana, its assigns or designated agent or representative.

Be it resolved by the McCordsville Town Council, McCordsville, Indiana, that the dedications shown on this plat are hereby approved and accepted this ______ day of ______, 2021.

President

CERTIFICATE OF OWNERSHIP

We, Grand Communities, LLC., does hereby certify that it is the owner of the property described in the above caption and that as such owner it has caused the said above described property to be surveyed and subdivided as shown on the herein drawn plat, as its free and voluntary act and deed.

Grand Communities, LLC. A Kentucky Limited Partnership By Fischer Development Company its General Partner

By:______ Todd E. Huss, President

This is an acknowledgement clause; no oath or affirmation was administered to the signer. The Foregoing instrument was acknowledged before me this ______ day of _______, 2021 by Todd E. Huss, President of Grand Communities, LLC, a Kentucky limited liability company, on behalf of the

No.	tary Public
My	Commission Expires

REGISTERED LAND SURVEYOR'S CERTIFICATE

I, THE UNDERSIGNED, HEREBY CERTIFY THAT I AM A REGISTERED LAND SURVEYOR, LICENSED IN COMPLIANCE WITH THE LAWS OF THE STATE OF INDIANA AND THAT THE WITHIN PLAT REPRESENTS A SUBDIVISION OF THE LANDS SURVEYED WITHIN THE CROSS—REFERENCED SURVEY PLAT, AND AS EXCEPT AS NOTED, THERE HAS BEEN NO CHANGE FROM THE MATTERS OF SURVEY REVEALED BY THE CROSS—REFERENCED SURVEY ON ANY LINES THAT ARE COMMON WITH THE NEW SUBDIVISION. I FURTHER CERTIFY THAT THE SAID SUBDIVISION WAS PLATTED UNDER MY DIRECT SUPERVISION AND CONTROL AND IS TRUE AND CORRECT TO THE BEST OF MY KNOWLEDGE AND BELIEF.

REDACTION STATEMENT:

"I AFFIRM, UNDER THE PENALTIES FOR PERJURY, THAT I HAVE TAKEN REASONABLE CARE TO REDACT

EACH SOCIAL SECURITY NUMBER IN THIS DOCUMENT, UNLESS REQUIRED BY LAW."

TERRY D. WRIGHT, PS INDIANA REGISTRATION NO 9700013		
STATE OF)) SS:	
COUNTY)) 33.	
BEFORE ME THE UNDERSIGNED NOTARY PUBLIC, IN AND FOR THE COUNTY AND STATE, PERSONALLY APPEARED TERRY WRIGHT AND ACKNOWLEDGED THE EXECUTION OF THE FORGOING INSTRUMENT AS THEIR VOLUNTARY ACT AND DEED.		
WITNESS MY HAND AND NOTARY SEAL THIS DAY OF, 2021.		
SIGNATURE:	PRINTED	

MY COMMISSION EXPIRES:_____

RESIDENCE:_____

4 OF 4

COUNTY OF